

Grand Valley Metropolitan Council

Annual Report Fiscal 2016

GVIMC

Ensure Trust Credibility and Confidence

GVIMC

Cooperation Collaboration Partnerships

- Advocate for West Michigan in Washington D.C. & Lansing
- Presentations to numerous local governments and civic groups



- Hosted Flint Water and Detroit Public Schools Symposium in Grand Rapids
- DAS Tower Consortium Formed
- Crisis Intervention Training Collaboration





- Senator Peters' Chief of Staff Meets with GVMC
- GVMC Environmental Programs featured at Fifth Third Ballpark



- GVMC Presents Regional Cooperation at The Right Place Investor Breakfast to over 400 Business Leaders
- Clean Air Coalition Begins 22nd Year
- LGROW Mascot "Major Runoff" makes multiple appearances in West Michigan



- State Awards GVMC \$235,000 Regional Prosperity Grant to GVMC
- 2017/2020 GVMC Transportation Improvement Plan Approved
- GVMC data collection van completes analysis on 1,600 miles in the federal highway system and 1,270 local miles
- GVMC contracts with 12 communities for data collection and analysis
- GVMC Hosts 21st Century Infrastructure Commission Listening Tour

 Regional Collaboration Meeting Held in Ludington with Congressman Bill Huizenga





GVMC Hosts Luncheon with Valerie Brader, Executive Director Michigan Agency for Energy



Regional West Michigan
 Watershed Collaborative Continues
 with GVMC and Partners in
 Holland and Muskegon



• Environmental Programs Hosts 13th Spring Forum with over a 100 in attendance



- 120 People attend RPI meeting to vote on Projects of Regional Economic Importance.
- GVMC Environmental Programs
 Partnership with Holland and Muskegon voted Project of Regional Economic Importance and second round RPI funding.
- EPA awards \$340,065 to GVMC from Great Lakes Restoration Initiative for Stormwater Implementation and Education
- Contracted with Grand Rapids Whitewater for facilities space, coordination and support.





 Board of Directors Approves Budget with NO dues increases for FY 2017. This is the 2nd year with no dues increases for any programs.



 GVMC hosts Wayne County Executive Discussion on Michigan Economics





- GVMC forms West Michigan GIS Users Group, Over 30 join
- REGIS Reorganization and System Upgrade Completed
- REGIS Completes 1 year with no system failures
- Appointment of a new REGIS Advisory Committee





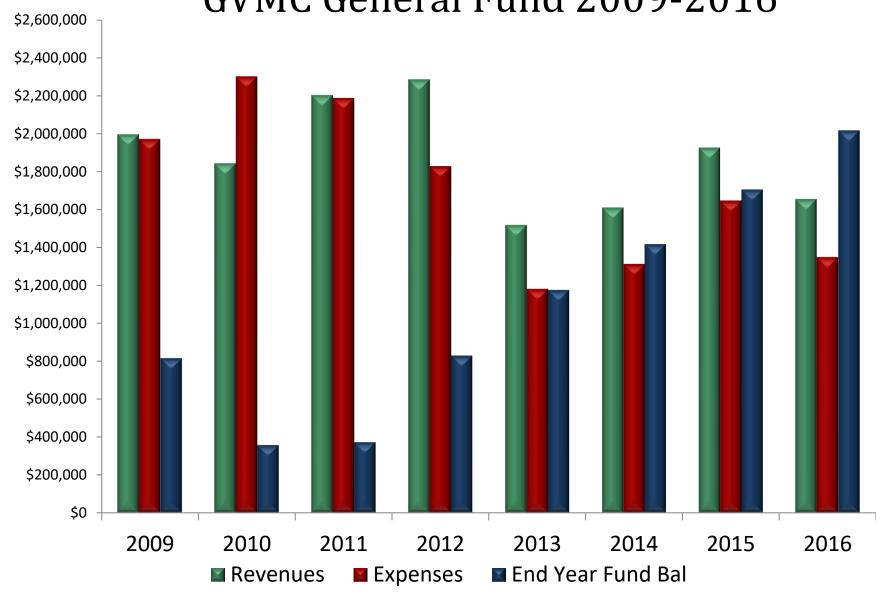


GVMC

Management for Long-Term Financial Sustainability Continues ___



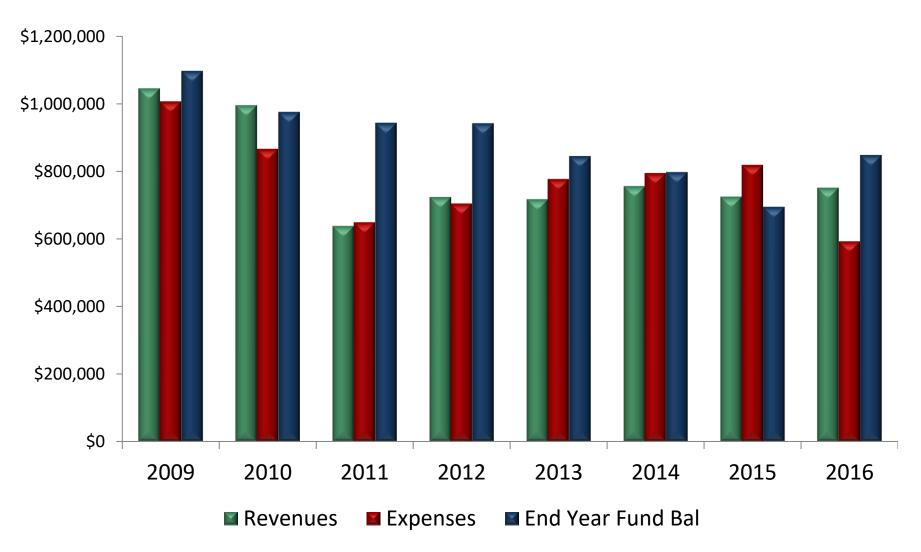
GVMC General Fund 2009-2016







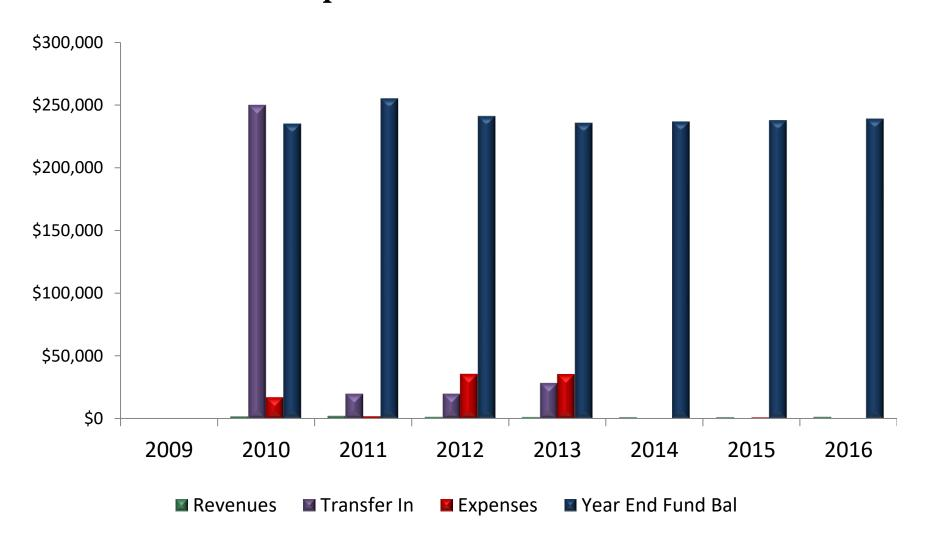
REGIS Fund 2009-2016





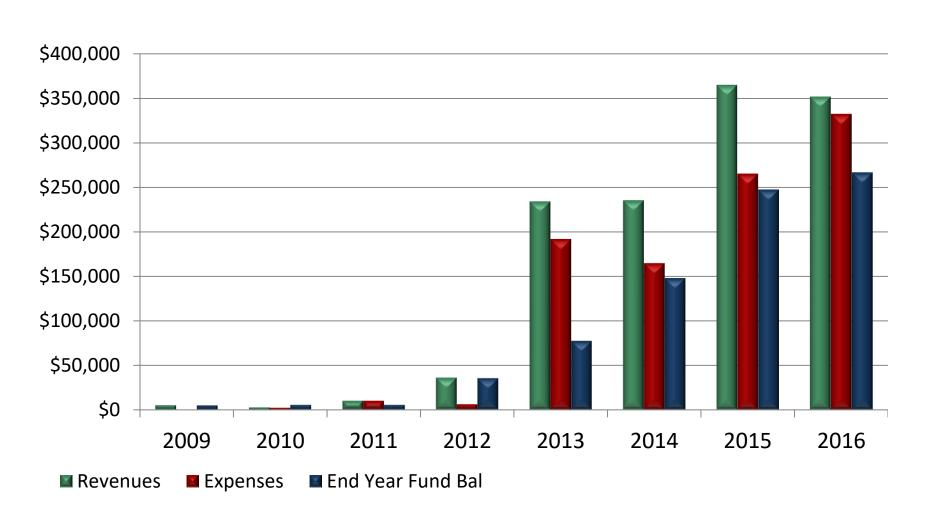


REGIS Capital Account 2009-2016



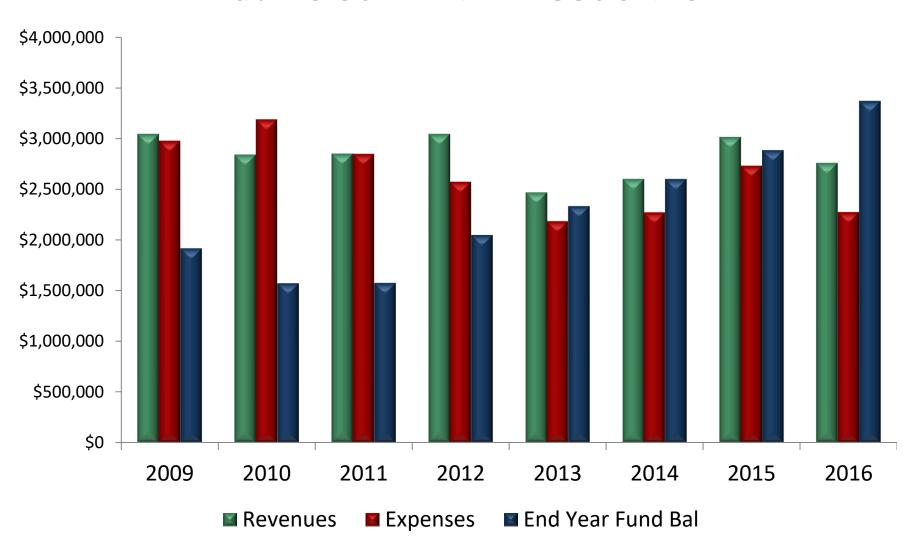


Environmental Programs 2009-2016





GVMC COMBINED ACCOUNTS





2016 Audit



Vredeveld Haefner, LLC

Regional Prosperity Initiative V

- Stakeholders
 - Transportation MPO's and Planning Agencies
 - Economic Development Agencies
 - Work Force Development
 - Higher Education
 - Adult Education
 - Private Sector
 - Foundations
- The process included dozens of meetings throughout the region with collaboration by hundreds of people.
- GVMC Awarded RPI Grants
 - \$250,000 in 2014
 - \$228,750 in 2015
 - \$235,000 in 2016





Regional Prosperity Initiative

- RPI Grant Process has supported 9 projects of regional importance and additional collaboration efforts.
 - Muskegon Port
 - Protecting Lake Michigan Water Quality
 - Connect West Michigan
 - Regional Dashboard
 - Community College Collaboration
 - West Michigan Water Systems
 - Hardy Pond Dragon Trail
 - Regional Force Main Project
 - Grand River Revitalization





RPI Award Meeting with Senator Gary Peters



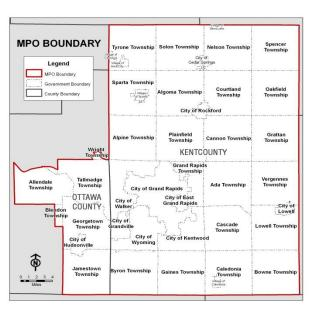


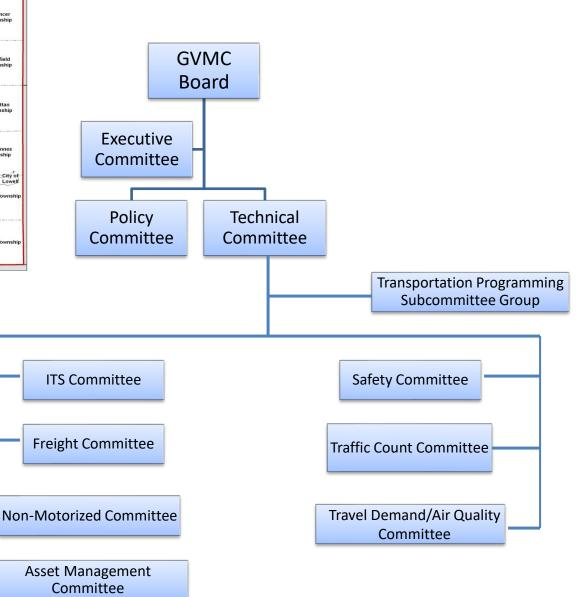


Metropolitan Planning Organization MPO



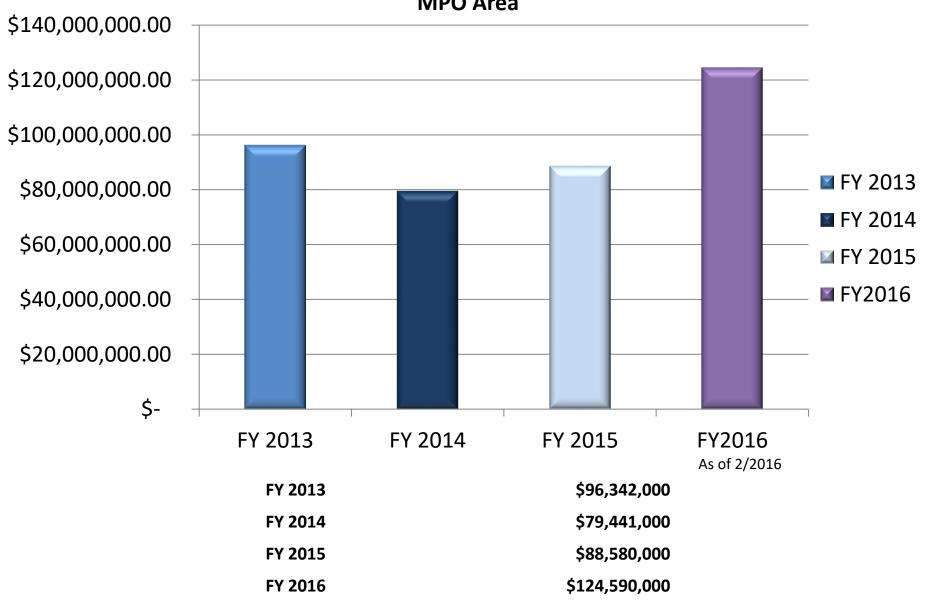
GVMC MPO Forum





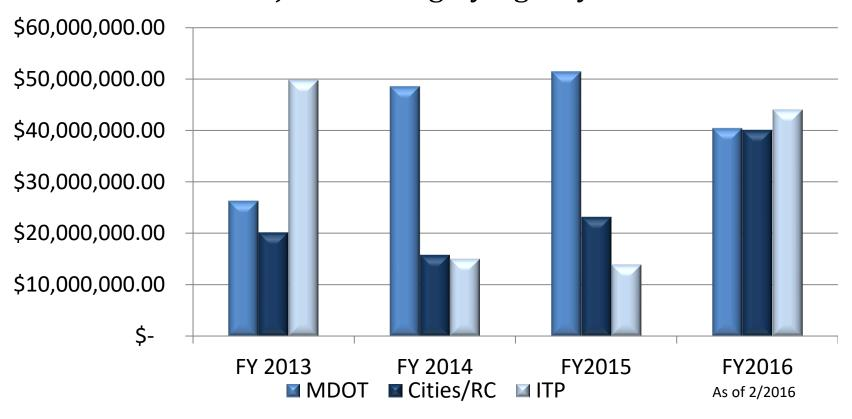
GVMC

Transportation Investment MPO Area





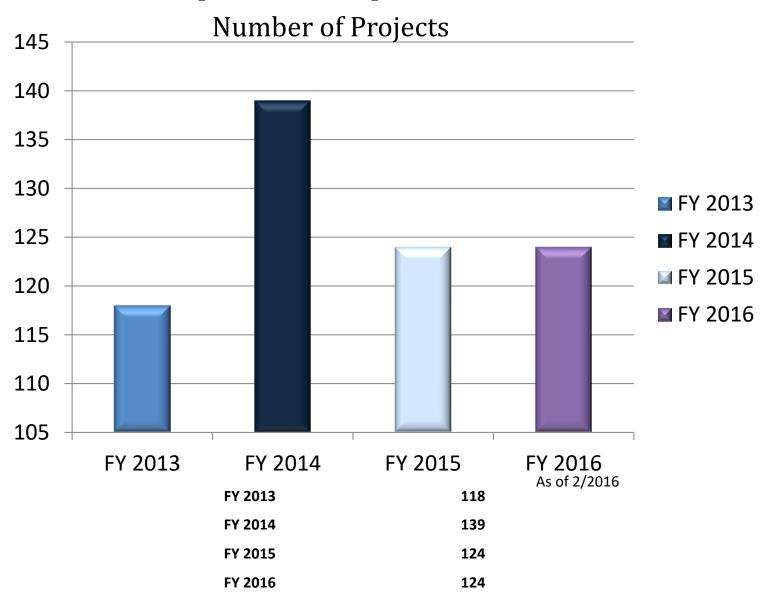
Project Funding By Agency



	MDOT	Cities/RC	ІТР
FY 2013	\$26,302,000	\$20,180,600	\$49,860,000
FY 2014	\$48,577,600	\$15,796,396	\$15,067,300
FY 2015	\$51,445,895	\$23,187,111	\$13,947,263
FY 2016	\$40,409,467	\$40.100,260	\$44,080849



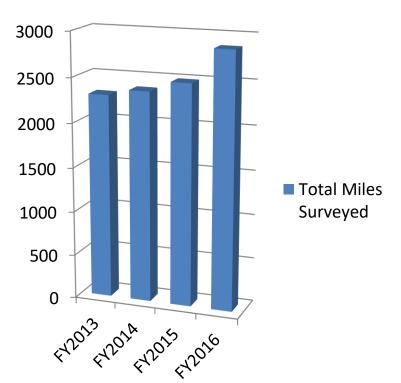
Transportation Improvements

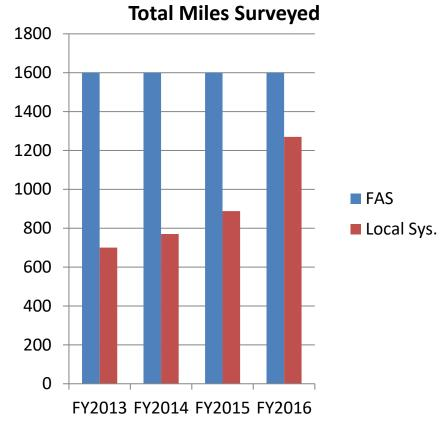




Pavement Condition Survey



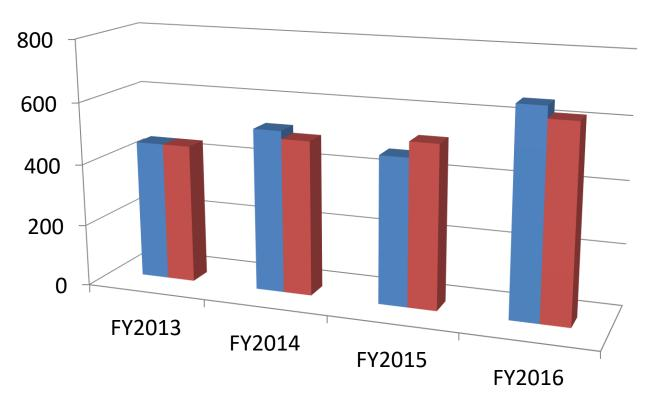




	Federal Aid System	Local System
FY 2013	1600	700
FY 2014	1600	770
FY 2015	1600	888
FY 2016	1600	1270



Traffic Count Data Collection



■ MPO ■ Local Agencies

	МРО	Cities/RC
FY 2013	450	450
FY 2014	525	500
FY 2015	475	525
FY 2016	662	624



GVMC Regional Geographic Information System





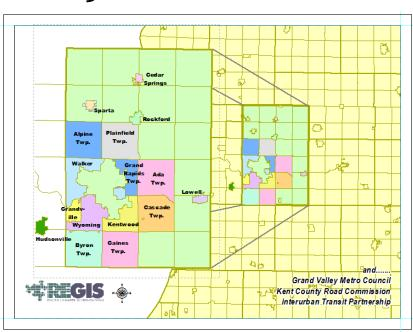
Regional Geographic Information System (REGIS)

• Full GIS Support for:

- 9 cities and 1 village
- 7 townships
- 3 other organizations
 KCRC, The Rapid & GVMC

Major Mission:

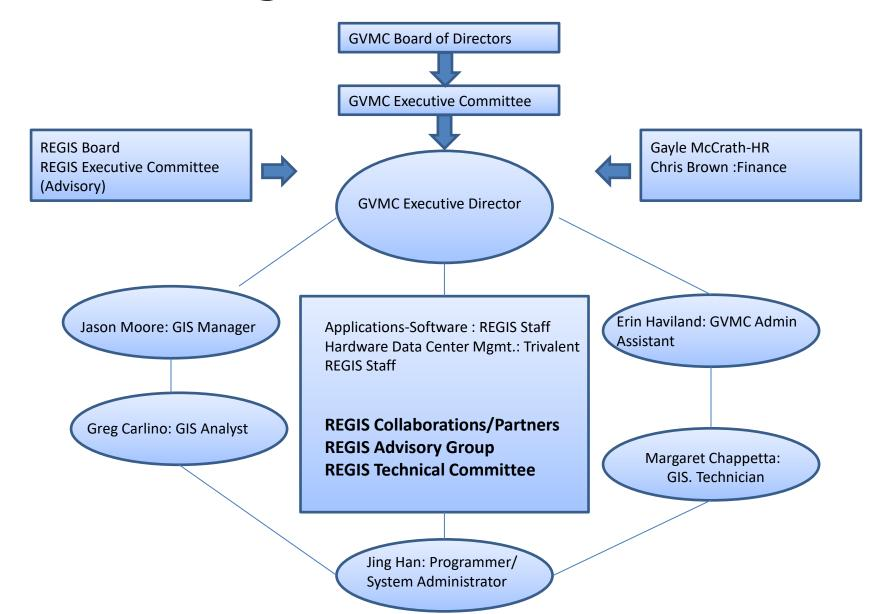
Fully Support the activities of REGIS members by providing and maintaining accurate, current and complete geospatial data and services while seeking partnership and collaboration opportunities across the West Michigan Area







Organization Structure



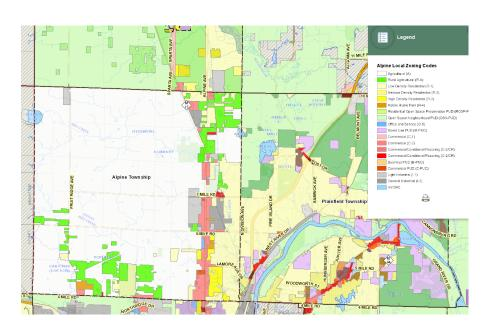


Service Portfolio



Regional GIS Experts

- Help Desk & On Site Visits
- Training Program
- GPS Hardware Support
- Document Management
- Application Development, eREGIS & ArcGIS Online
- Custom Mapping & Data Updates
- Analysis & Modeling







Major Accomplishments in



2016

- GIS Database Migration –
 Oracle to Microsoft SQL Server
- Achieved system stability with no unplanned downtime in 2016
- Completed Collection of data for Single
 Source Project Zoning & Master Plan
- Data Center Reconfiguration
- Formation REGIS Advisory Sub-Groups by Service Areas
- Held Biannual West Michigan GIS User Group Meetings
- >Spring Meeting: State of Michigan
- >Fall Meeting: GRACE Project
- Outreach at Professional Organization Meetings
- > City Managers Meeting
- >West Michigan Municipal Engineers
- >Kent ISD Educational Videos
- > IMAGIN Newsletter Article











Review of 2016 Goals

- Build upon internal GVMC communications between programs
 - **✓** Completed
- Seek out and attract new members and collaborations and partnerships*On going
- Evaluate software/database used & IT Support Level
- **✓** Completed
- •Develop 5 year Capital Improvement Plan for Data Center
- *Carry over to 2017
- •Individual Service Area Work Sessions (REGIS Advisory)
- **✓** Completed
- •Fully integrate REGIS involvement in Environmental & Transportation Programs
- **✓** Completed



Data Center Upgrade Progress



- Recommend Phases:
 - 1.) Core Server environment and infrastructure upgrades
 - ✓ Completed October 2015
 - 2.) Replacing Key Networking Components, Switches & Routers
 - ✓ Completed January 2016
 - 3.) Evaluate Citrix Environment Upgrade or Identify new system
 - ✓ Completed Summer 2016
 - 4.) Implementation of a new ongoing maintenance strategy/ 5 year capital improvement plan

In Progress

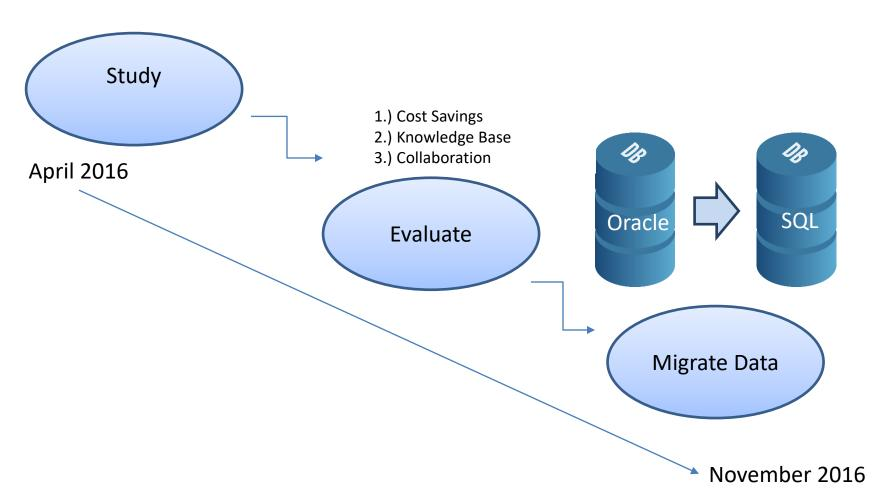
- 5.) Oracle vs Microsoft SQL
- ✓ Completed Fall 2016





Oracle to Microsoft SQL Server

Project Steps

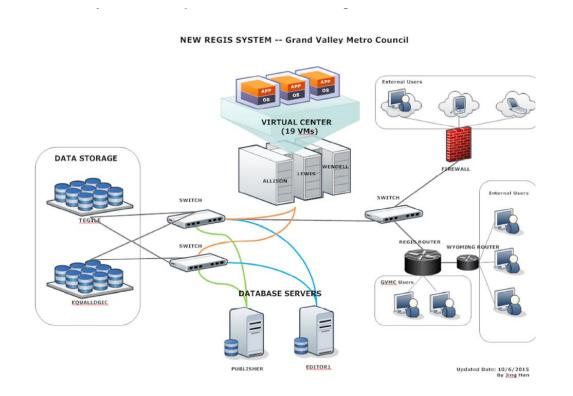


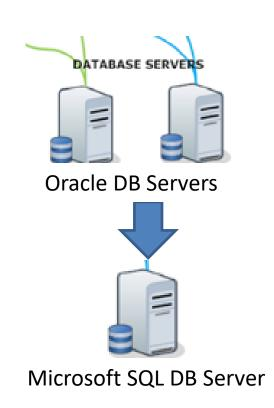




Project Highlights

- Moved over 9 databases with 2 terabytes of data to new SQL database
- Further reduced hardware -Virtual database server









6 year Savings Outlook


	SAVINGS over 6 Fiscal Years	\$ 171,234.00	
TOTALS	41	,400.00	212,634.00
2020	1	,800.00	35,439.00
2019		,800.00	35,439.00
2018	1	,800.00	35,439.00
2017		-	35,439.00
2016		-	35,439.00
2015	36	,000.00	35,439.00
Fiscal Year	r Cost for SQL licenses a	nd upgrade	ORACLE fee



Data Center Reconfiguration



















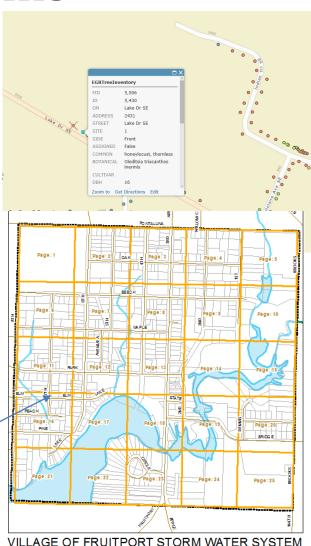


New Web Based GIS Platforms

- REGIS- Asset Management Mapping Field Data Editing
- >Tree Inventory
- >Sign Inventory
- >Fire Hydrant Inventory
- REGIS Wyoming Crime Online Map *Public*
- REGIS Assessor Sales Comp Tool (Web Based)
- Environmental -Storm Water Mapping Village of Fruitport
- Environmental Data Repository *LGROW & Public*
- Transportation Non-Motorized Facility Finder *Public*

**Created and implemented largest number of new web based GIS platforms created in the history of REGIS









A look ahead to 2017

- Expand Web Based GIS Tools that benefit the Region
- Seek out and attract new members, collaborations and partnerships
- Continue to support and respond to Geospatial needs of REGIS stakeholders as well as internal GVMC programs
- Increased Professional Development
- Develop 5 year Capital Improvement Plan for Data Center



GVMC Environmental Programs



NPDES Stormwater Program

- ➤ 26 Permittees in Kent & Ottawa Counties participating
- Model Stormwater Ordinance completed and submitted to MDEQ
 - Developed LGROW Design Tool
- ➤ 20 individual stormwater ordinances submitted in 2016
 - Pending State Approval



NPDES Stormwater Program

- >SAW grant \$574,000
 - Data Repository
 - ➤ Illicit Discharge & Elimination Program
 - Municipal Employee
 Training and Tracking
 - **≻**Public Education







Training Topic Area	Employee Group to Receive Training	Training Frequency Goal	Potential Training Type	
Disposal of O&M waste	Collection System Maintenance Group	Ongoing	Written O&M Procedures	
	Contractors	Contract	Written contract requiren	nents
Training completed:	The Operation and Maintenance of Wastewater Collection Service training noted above includes managing a collection system O&M program, supervising a sewer cleaning program, and complying with the NPDES permit and applicable rules and regulations.			



Lower Grand River Organization of Watersheds

Goal 1 – Healthy Watersheds

Great Lakes Restoration Grant
Awarded \$340,000 from EPA to
reduce 1.5 million gallons of
stormwater from entering the
Grand River. Working with 11
watershed partners.

Friends of Indian Mill Creek
Working with 3 communities and 3
school districts to identify and
remediate impairments.









Goal 2 - Engaged Community

Involved with 6 schools through Groundswell to provide watershed education and placebased project learning opportunities to over 500 students.

Updated Website, Facebook Instagram, Twitter with a reach of over 9,000 people.

Goal 3 – Robust Organization

Hosted 13th Annual Grand River Spring Forum with over 100 attendees.


Signed Memorandum of Agreement with Middle and Upper Grand Organizations to establish the Grand River as a State-designated Water Trail.

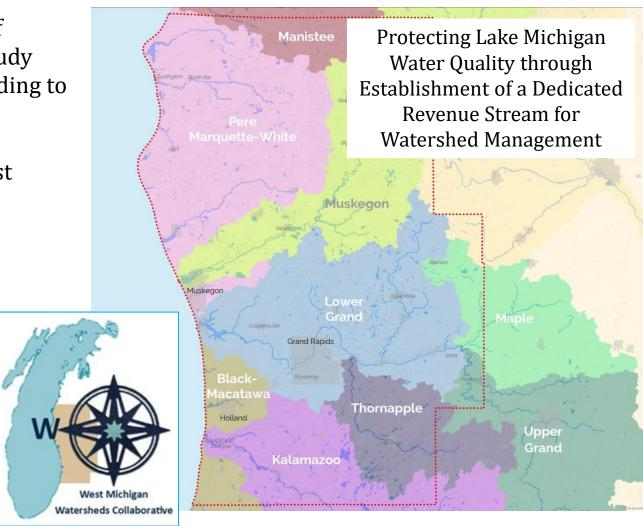




Regional Prosperity Initiative

- ✓ Completed Evaluation of Funding Mechanisms Study
- ✓ Awarded 2nd year of funding to apply findings
- ✓ Develop public/private partnerships within West Michigan Watershed Collaborative

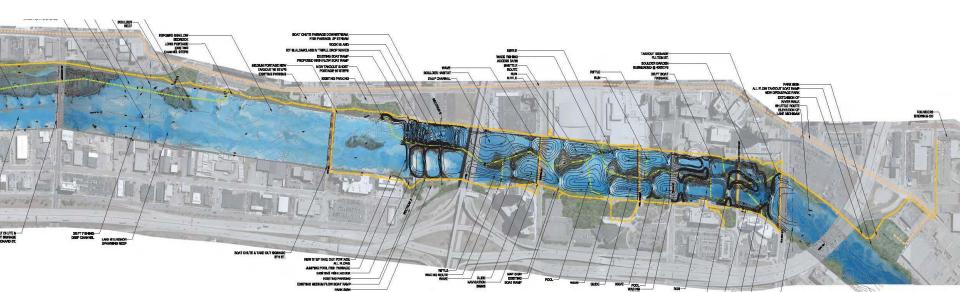






Grand River Revitalization and Rapids Restoration Project

- Finalizing NEPA requirements
- Conducting outreach to upstream and downstream communities
- Establishing long-term organizational structure
- Providing regional leadership





Grand Valley Metropolitan Council

Annual Report 2016



