

Grand Valley Metropolitan Council

Annual Report

Fiscal 2020-2021

GVIMC

Ensure Trust Credibility and Confidence

GVIMC

Cooperation Collaboration Partnerships

GVMC

Management for Long-Term Financial Sustainability Continues ___

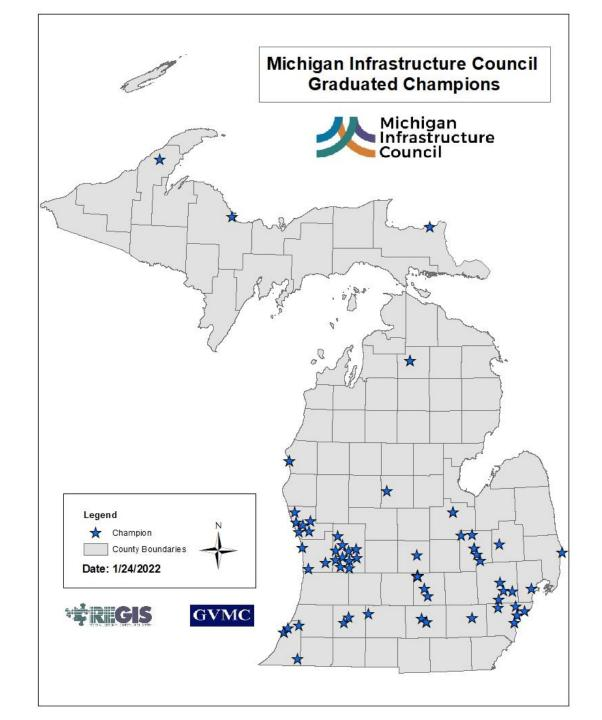


2020-2021 Audit



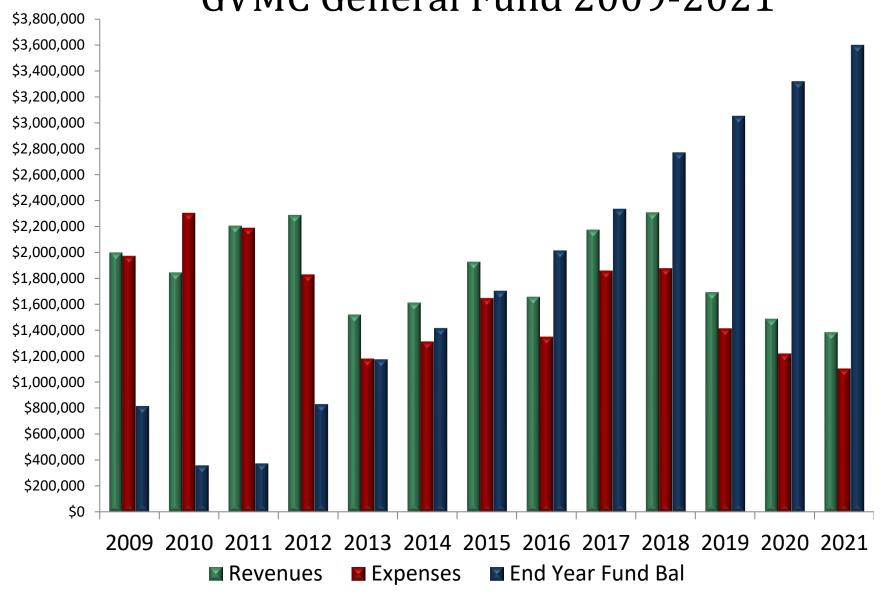
Doug Vredeveld, CPA Vredeveld Haefner, LLC Local Government
Leaders and
Infrastructure Staff
Received \$1,000
Scholarships to Attend
Asset Management
Champions Program
through the Michigan
Infrastructure Council.

If you would like to recommend someone for the next session of Champions
Training, please contact John



GVMC

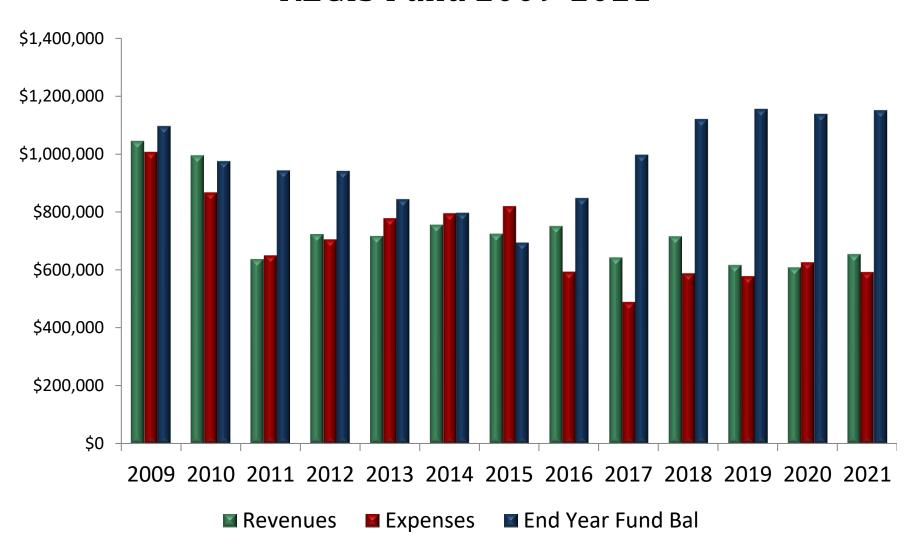
GVMC General Fund 2009-2021





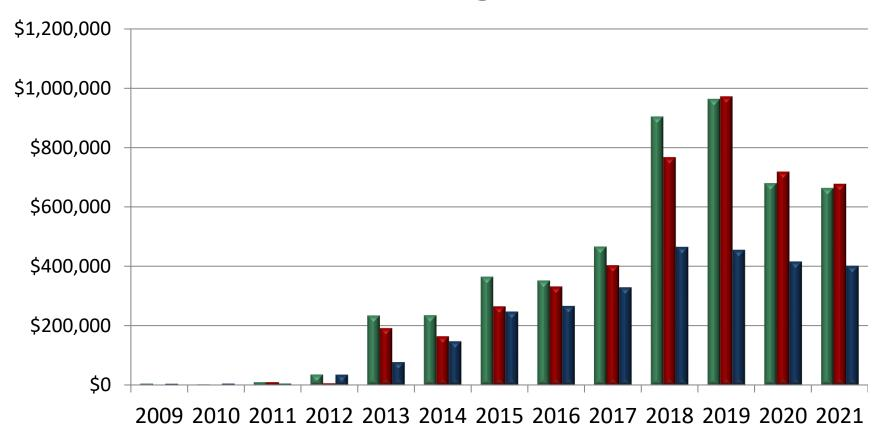


REGIS Fund 2009-2021





Environmental Programs 2009-2021

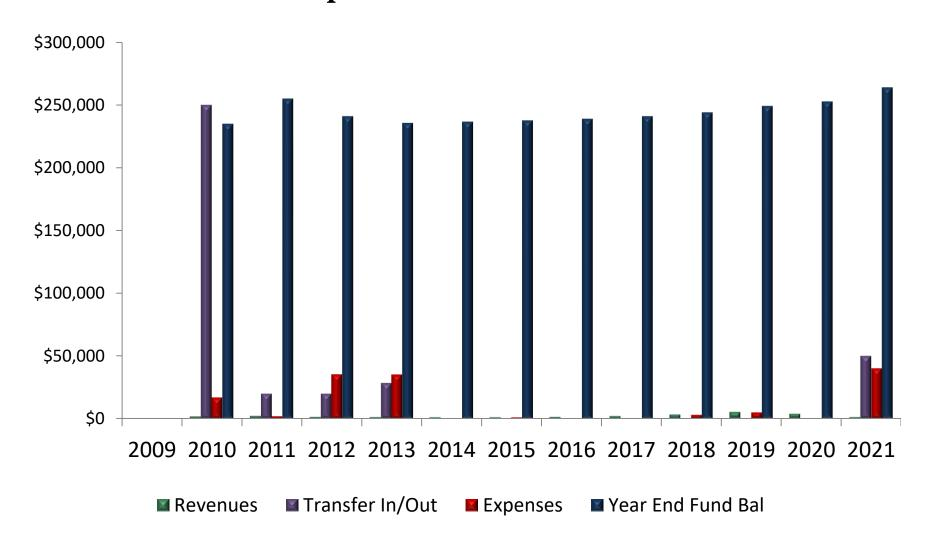


■ Revenues
■ Expenses
■ End Year Fund



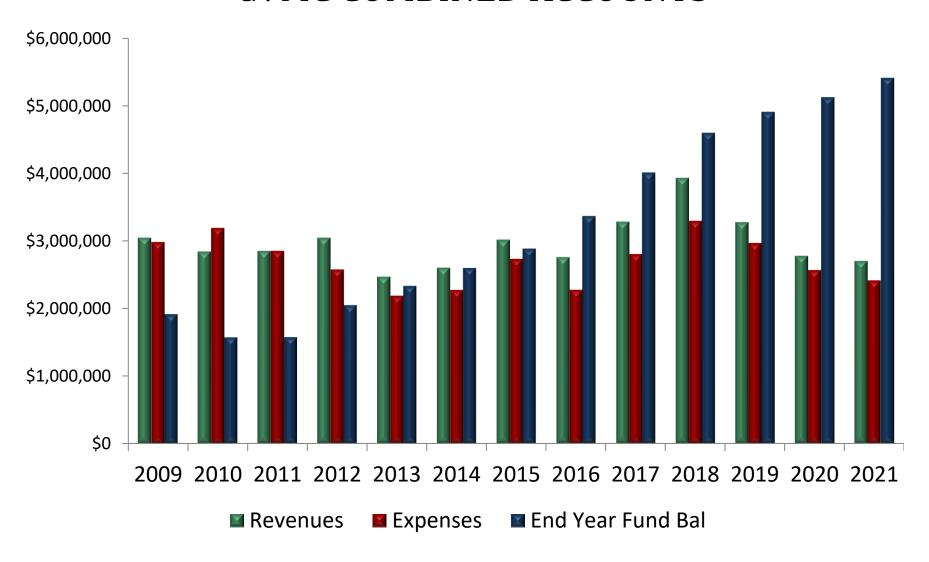


REGIS Capital Account 2009-2021





GVMC COMBINED ACCOUNTS





GVMC Environmental Programs

GVMC

Staff







- Wendy Ogilvie
 - Director of Environmental Programs
- Cara Decker
 - Stormwater Program Coordinator
- Courtney Cromley
 - Outreach and GIS Coordinator
- Senci Pace
 - Environmental Programs Associate
- Josh Arnold
 - Aquatic Specialist







NPDES Stormwater Permits

- Assisted with Permit Public Notices
- 20 Permits Issued
- New Stormwater Standards in effect
- TMDL Water Quality Sampling Sites selected for 2022
- Continued Permit Public Education and Outreach

Environmental Education

2,566 students reached

229 Trees planted at 13 schools

31 Rainscaping Site Assessments


194 people attending Rainscaping Virtual Workshops 45 Events both inperson and virtual with over 375 attendees



Watershed Monitoring

- 2 Freshwater Mussel Surveys
- 4 Grand River Restoration Photo Monitoring Stations
- 4 Sections of Grand River Surveyed for Fish Community
- 8 months of Grand River Restoration Area Angler Counts
- 10 macroinvertebrate sampling sites







LGROW's Annual Report

- Updated LGROW's Strategic Plan
- Incorporated DEI Values
- 1,700+ Facebook Followers
- 100,000+ People Reached on Facebook
- 13,097 Website Visits
- 15 Adopt-a-Drain Communities
- 891 Drains Adopted
- 3 tours with elected officials
- 18th Annual Grand River Spring Forum:
 - 11 days of Learn, Help, Explore
 - Over 200 attendees



New Grant Partners and Funding

- MSU Extension MiCorps Volunteer Monitoring
- EGLE Low Impact Development Rainscaping
- Wege Foundation Grand River Coastal Corridor Study
- WM Prosperity Alliance Sustainable Watershed Funding
- U.S. EPA EPA Advance Program Clean Air, Clean Water
- The Wege Foundation NWF Sacred Grounds
- MSU Clean Boats, Clean Waters
- Funding Awarded in FY 2021 \$621,361



Metropolitan Planning Organization MPO













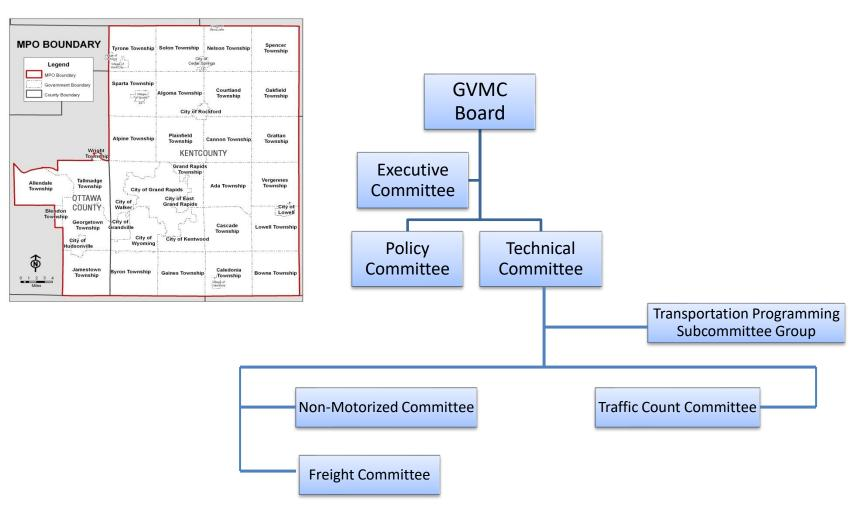




Mike Zonyk
Transportation Planner
Bradley Doane
Transportation Planner
Mara Gericke
Transportation Planner



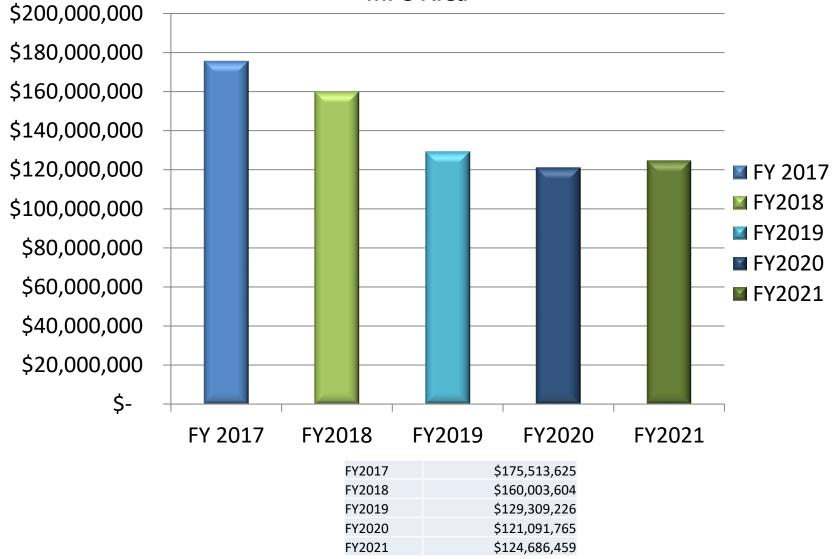
MPO Forum





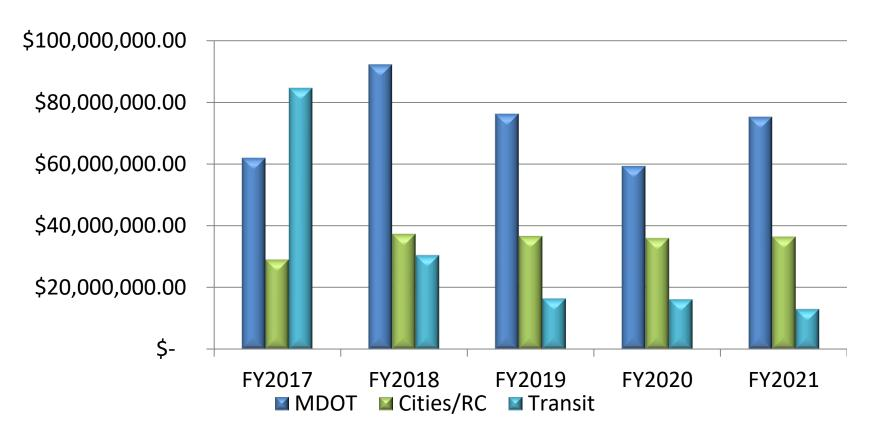
Transportation Improvement Program (TIP): Total Investment







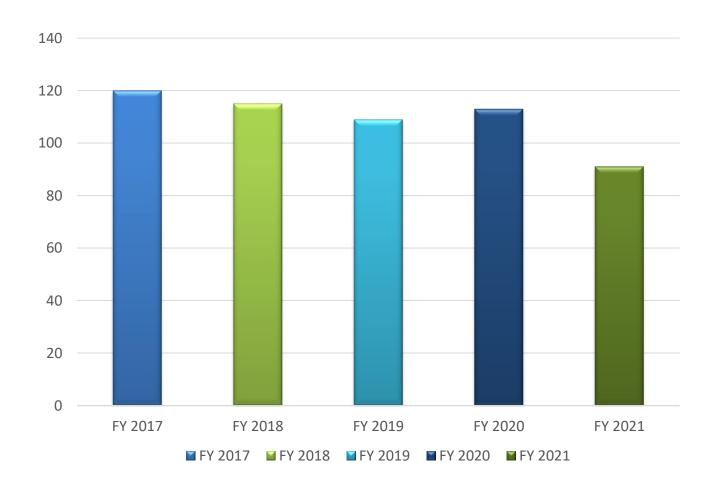
TIP: Project Funding By Agency Type



	MDOT	Cities/RC	Transit
FY2017	\$ 61,961,512.00	\$ 28,973,563.00	\$ 84,578,550.00
FY2018	\$ 92,205,010.00	\$ 37,285,362.00	\$ 30,513,232.00
FY2019	\$ 76,247,019.00	\$ 36,645,528.00	\$ 16,416,679.00
FY2020	\$ 59,329,404.00	\$ 35,946,362.00	\$ 16,183,506.00
FY2021	\$ 75,261,410.00	\$ 36,409,237.00	\$ 13,015,812.00



TIP: Number of Projects

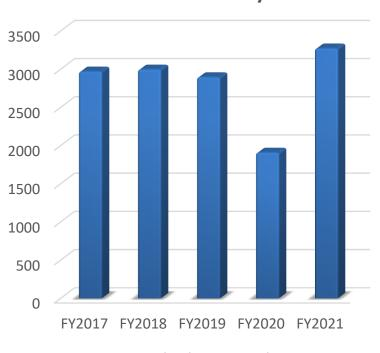


FY 2017	120
FY 2018	115
FY 2019	109
FY 2020	113
FY 2021	91



Pavement Condition Survey









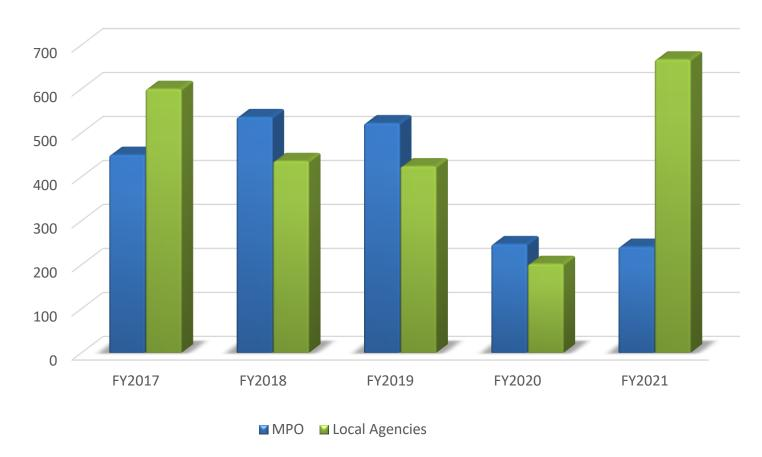
FY201/	29/0
FY2018	2996
FY2019	2895
FY2020	1908
FY2021	3272

Includes contracts: 328				
mi for The MACC (fed				
aid), 248 mi for				
Kalamazoo County				
(locals), and 164 mi for				
Portage (locals)				

	<u>FAS</u>	Local
FY2017	1600	1370
FY2018	1604	1392
FY2019	1604	1295
FY2020	981	700
FY2021	1874	1398



Traffic Count Data Collection

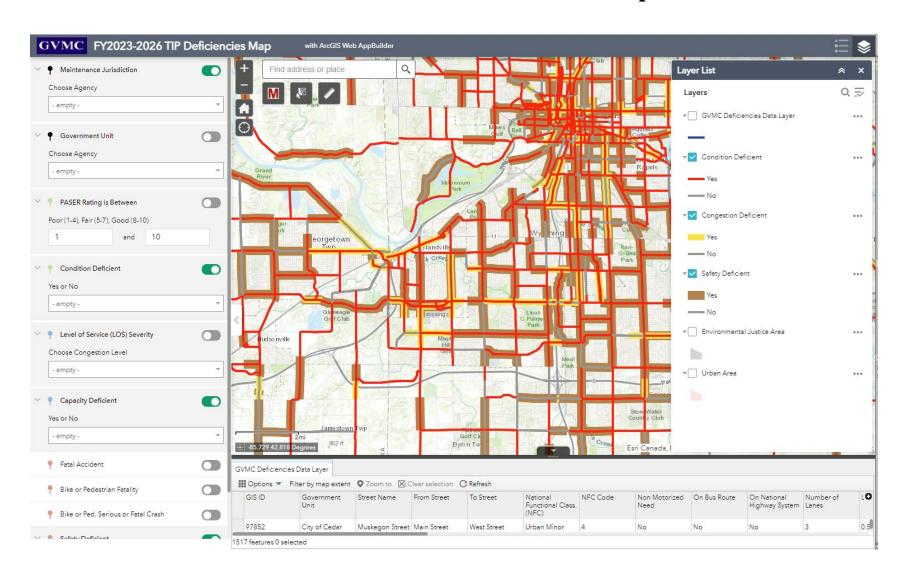


GVMC reimburses members 80% for counts taken on the MPO system, and purchases traffic count equipment for members to use to complete the needed counts.

	MPO	Local Agencies
FY2017	450	600
FY2018	536	436
FY2019	522	424
FY2020	247	202
FY2021	241	667



TIP Deficiencies Map Application for FY2023-2026 TIP Development

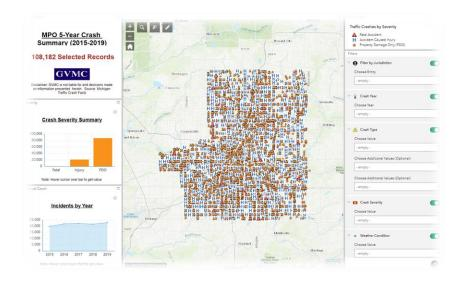




Expanded Safety Programs

- Safety Outreach program
 - Gave away over 11,000 nonmotorized safety items
 - Did 8 events
 - 25 active partnerships
- Interactive Crash Map Application
 - 5-year crash summary
 - Filter options and chart/graph summaries







Additional Transportation Highlights

- Clean Air Action back at some events
- Technical Assistance to Members
 - US-131 PEL Study
 - Wyoming ThoroughfarePlan
- Started a Nonmotorized Count Program
 - Manual counts at previously completed regional TAP project locations







GVMC

Regional Geographic Information System



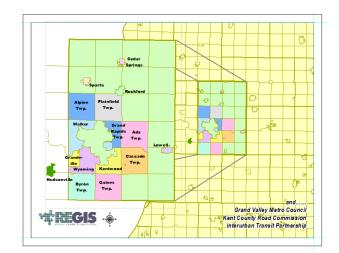




Regional Geographic Information System (REGIS)

• Full GIS Support for:

- 9 cities and 1 village
- 7 townships
- 3 other organizations KCRC, The Rapid & GVMC















Major Mission:

Fully Support the activities of REGIS members by providing and maintaining accurate, current and complete geospatial data and services while seeking partnership and collaboration opportunities across the West Michigan Area























Organization Structure







Jason Moore:
Director of GIS Services

Margaret Chappetta: GIS Analyst





GVMC Executive Director
John Weiss

Applications-Software: REGIS Staff
Hardware Data Center Mgmt.: Rehmann,
REGIS Staff & REGIS Technical Committee

REGIS Collaborations/Partners REGIS Advisory Group REGIS Technical Committee Gayle McCrath-HR Chris Brown: Finance



Jing Han: Programmer/ System Administrator

> Steven Musch: GIS Analyst





Major Accomplishments in 2021



- Financial Stability: REGIS Members Receive \$100,000 Rebate In 2021, 5 years = \$650,000 back to members
- Successfully Completed Server Room Hardware Upgrade on time and under budget
- •Sustained system stability with no unplanned down time in 2021 **This marks 6 years with no unplanned down time
- Continued Regional Collaboration Efforts in GIS
- Presentation at <u>Kent County Association of Assessing Officers (KCAAO)</u> Assessment and Technology seminar
- Leadership role in Michigan Infrastructure Council (MIC) data collection efforts for the "Dig Once Portal". Over 430 projects were submitted on behalf of REGIS Members

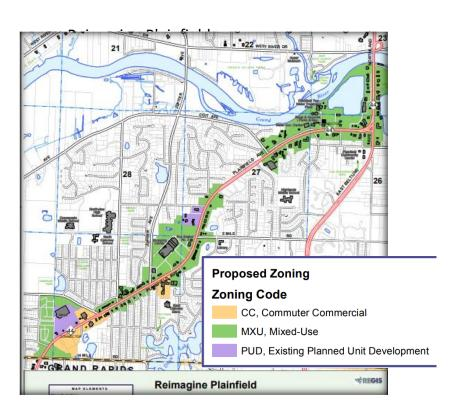




The Regional Leader in GIS

Regional GIS Experts

- Help Desk & On-Site Visits
- Training Program
- GPS Hardware Support
- Document Management
- Application Development,
- Custom Mapping & Data Updates
- Analysis & Modeling









Project Spotlights

- Fire/EMS Call Mapping Grand Rapids Township
- City of Walker Sidewalk Assessment

 Cascade Township Parks and Recreation Survey

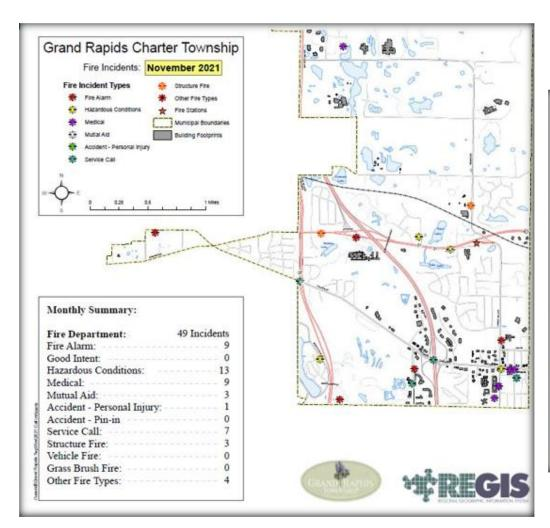



• City of Kentwood - Public Wi-Fi Locator Map





Project Spotlights

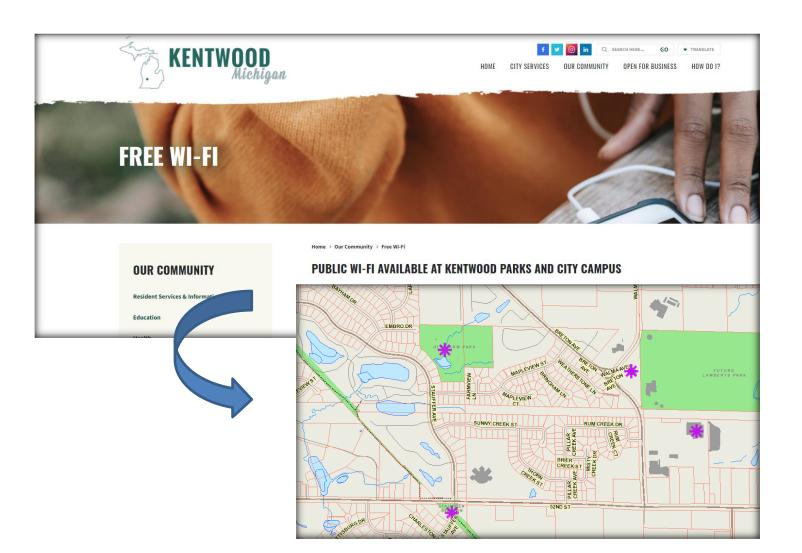








Project Spotlights







A look ahead to 2022

- Michigan Infrastructure Council Continued Involvement Expand Data Collection Efforts
- Complete REGIS Data Center Software Updates following the Software Master Plan
- Work with REGIS Advisory & Technical Committees to further enhance REGIS. Give users a platform to generate new ideas.
- Maintain and support members, collaborations and partnerships while seeking out new opportunities
- Continue to support and respond to Geospatial needs of REGIS stakeholders as well as internal GVMC programs
- Keep focus on REGIS Data Center. Future Planning



Grand Valley Metropolitan Council

Annual Report

Fiscal 2020-2021