

Grand Valley Metropolitan Council

Annual Report Fiscal 2014

GVIMC

Ensure Trust Credibility and Confidence

GVIMC

Cooperation Collaboration Partnerships

- Senator Carl Levin attends GVMC Breakfast
- Mayor and GVMC Chairman Jim Buck retires after 42 years of public service
- Al Vanderberg Elected Chairman
- Lowell and Ada Townships and the Village of Sand Lake join GVMC.







- Advocate for West Michigan in Washington
 D.C. and Lansing
- Presentations to numerous local governments and civic groups
- Center for Michigan GVMC Workshop

GVMC Conducts Strategic Visioning Session



- Metro Health Announces Merger with CHS at GVMC Lunch
- Governor Snyder Meets with GVMC
- 180 attend Regional Discussion led by GVMC at Governor's Economic Summit

 State Awards GVMC \$250,000 Regional Prosperity Grant



- House Speaker Jase Bolger attends GVMC Road Summit II
- West Michigan Strategic Alliance Donates Intellectual Property to GVMC
- Appointed to Governor Snyder's Regional Reinvention Task Force
- Participation in Amway China Leaders in Development Program







- GVMC / LGROW meet with DEQ on collaborative efforts of stormwater discharge permits
- Expanded our Environmental Programs
 Department
- GVMC Conducts Street Maintenance Environmental Surveys







- GVMC Hosts Legislative Street Summit II with over 100 people in attendance including legislators, MDOT, local officials and business representatives.
- GVMC Provides Leadership on Personal Property Tax Reform
- Lt. Governor Calley signs PPT Reform Bill in Grand Rapids
- Environmental Programs Hosts 11th Spring Forum





- GVMC Environmental Programs Partnership with Holland and Muskegon named voted Project of Regional Economic Importance.
- 120 regional leaders attend session to vote on Projects of Economic Importance.
- REGIS releases new eREGIS apps
- MPO completes federal recertification audit

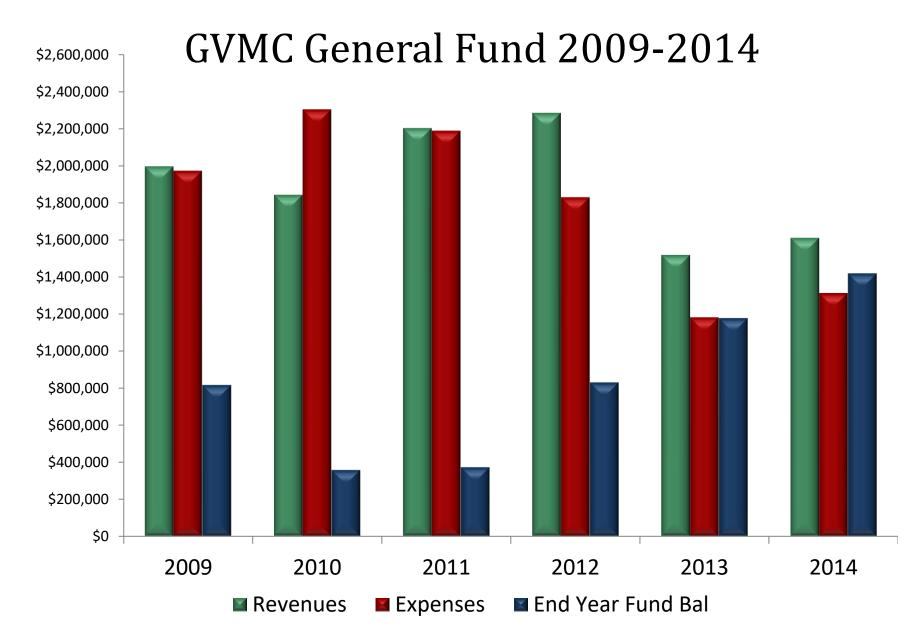




GVIMC

Cooperation Collaboration Partnering

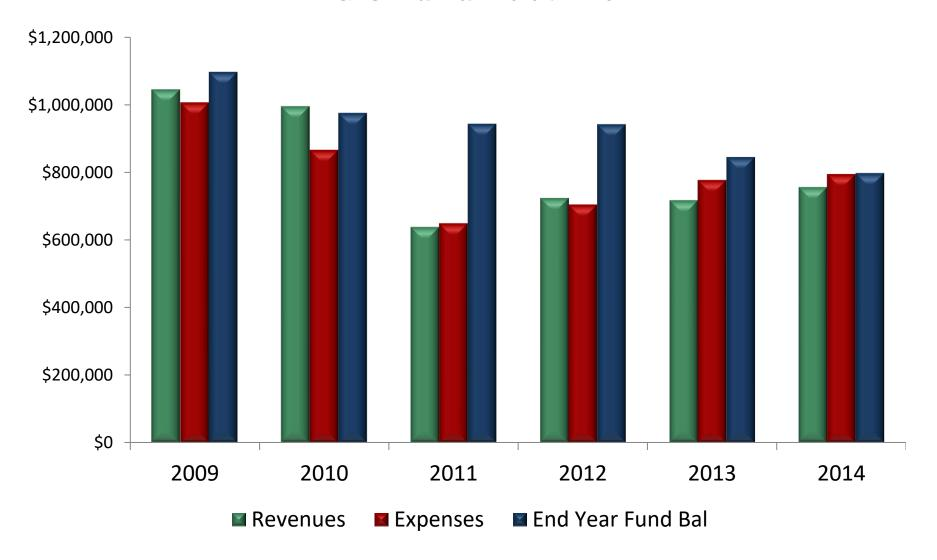








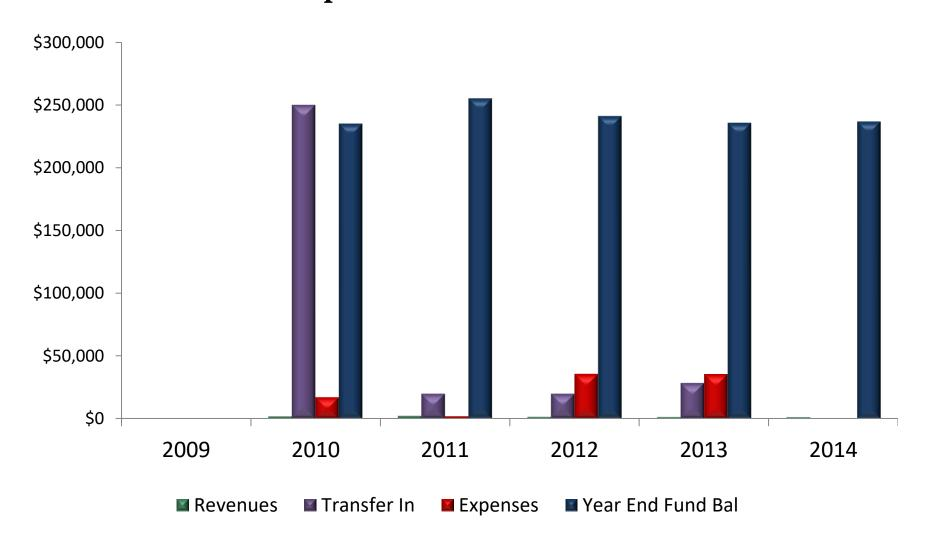
REGIS Fund 2009-2014







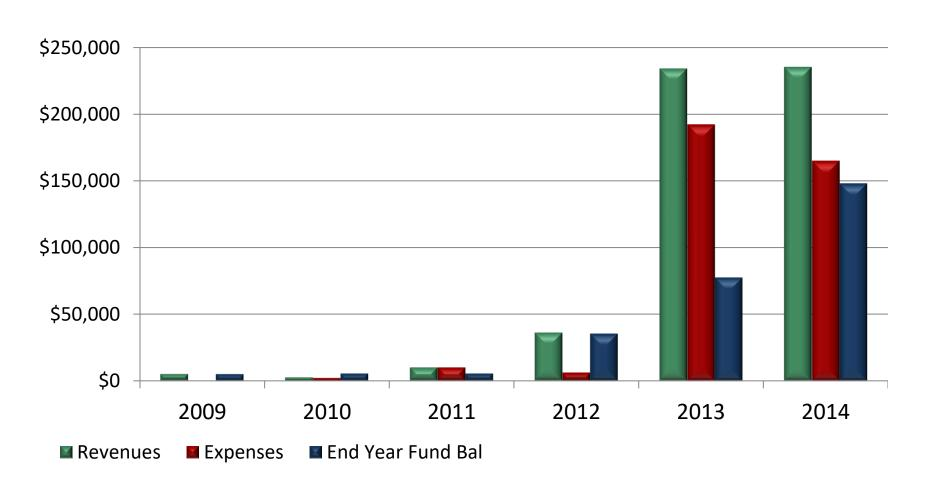
REGIS Capital Account 2009-2014





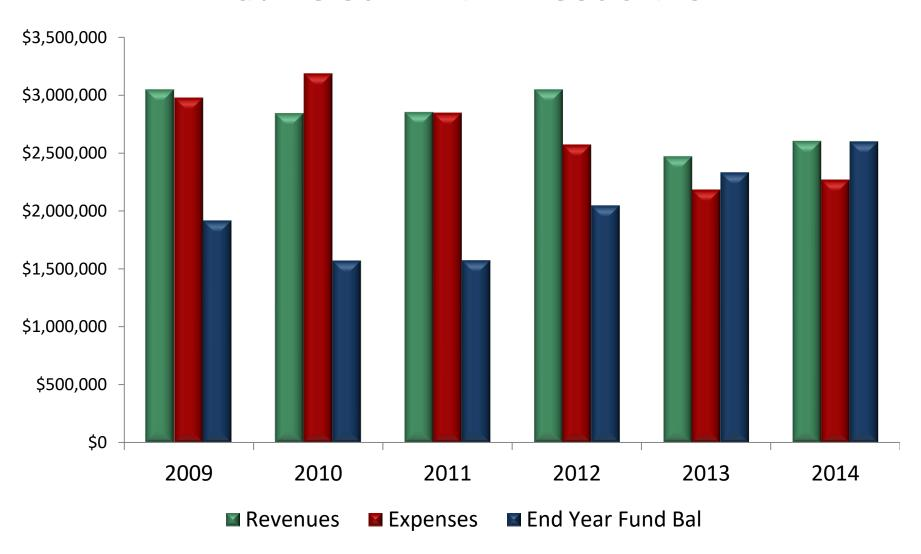


Environmental Programs 2009-2014





GVMC COMBINED ACCOUNTS





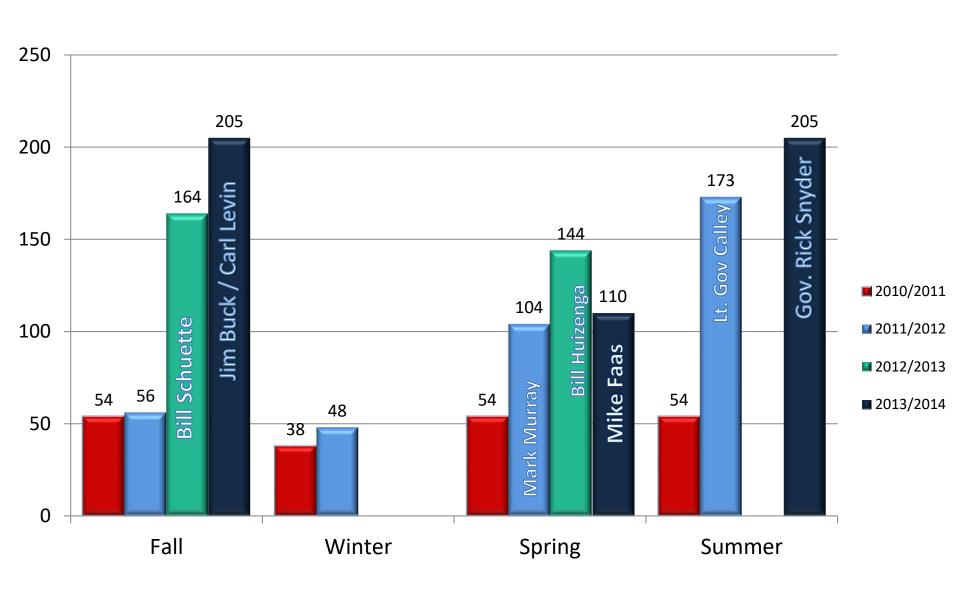
2014 Audit



Peter Haefner, CPA Vredeveld Haefner, LLC

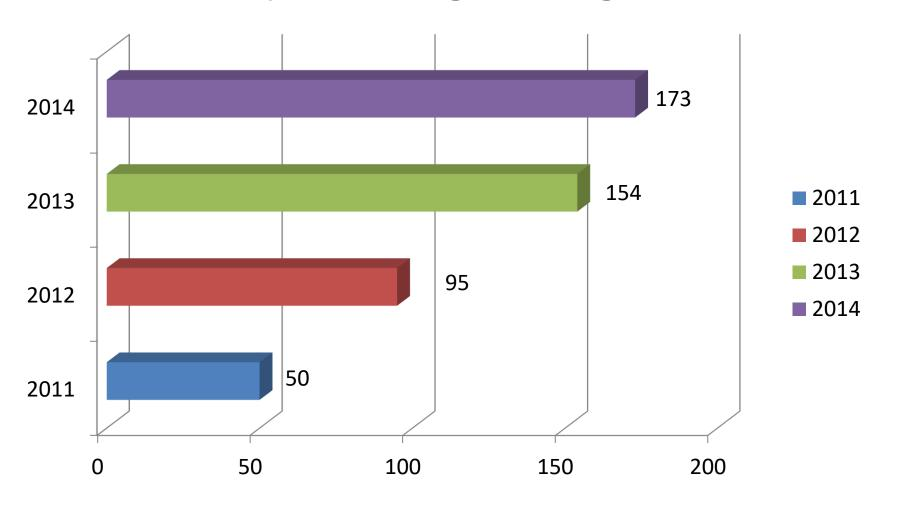


Quarterly Meeting Attendance





Quarterly Meeting Average Attendance




Governor Snyder's Regional Prosperity Initiative

 Challenges Regions to work collaboratively to better coordinate and integrate investments around economic development, workforce development & infrastructure.







- Stakeholders
 - Transportation MPO's and Planning Agencies
 - Economic Development Agencies
 - Work Force Development
 - Higher Education
 - Adult Education
 - Private Sector
 - Foundations
- The process included dozens of meetings throughout the region with collaboration by hundreds of people.
- GVMC Awarded \$250,000 RPI Grant





- 2014 RPI Grant Process culminated in the creation and acceptance of a 5-Year Prosperity Plan, as well as the selection of 6 Projects of Regional Significance.
 - Muskegon Port
 - Protecting Lake Michigan Water Quality
 - Emerge West Michigan
 - Connect West Michigan
 - Michigan Work Ready Communities
 - Muskegon Michigan Works



- The leadership, organization, cooperation and ultimate output from the process has brought the West Michigan Regional Prosperity Alliance accolades and has positioned the group as a leader and template for the initiative statewide.
- The process has forged strong collaborative ties between the stakeholder groups to levels previously unknown.
- The Initiative has continued to enhanced the Region's interaction & influence in Lansing and direct access to the Governor's office



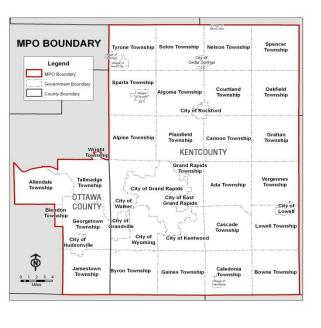


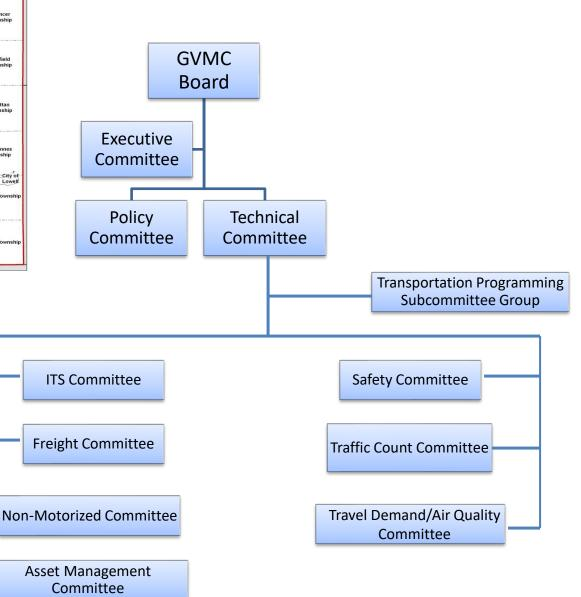


Metropolitan Planning Organization MPO



GVMC MPO Forum







GVMC MPO

Transportation Planning Responsibilities

Develop A Unified Work Program (UWP)



Develop and Manage A Metropolitan Transportation Plan (MTP)



Develop and Manage A Transportation Improvement Program (TIP)



GVMC MPO

Transportation Planning Responsibilities

GVMC began the development of the 2040 Metropolitan Transportation Plan.

The Plan will be based on the new MAP-21 Performance Based Planning requirements.

- Asset Management
- Congestion Management
- Freight
- Safety
- Non-motorized
- Transit







GVMC 2040 Metropolitan Transportation Plan Development

Public Outreach & Stakeholder Meetings 41 Meetings – 25 % Increase in Public Participation

All Elements of Transportation

(Condition, Capacity, Safety, Transit, Non Motorized, Air, Rail, Freight)

Needs & Financial Analysis (\$3 Billion unfunded need through 2040)

Environmental Justice & Consultation (1,100+ EJ notices sent – 200+ Consulted Agencies)

Transportation Priorities

(\$4.8 Billion in projects/programs identified through 2040)

Final MTP Document

(Meets all Federal Requirements – Completed on Schedule)



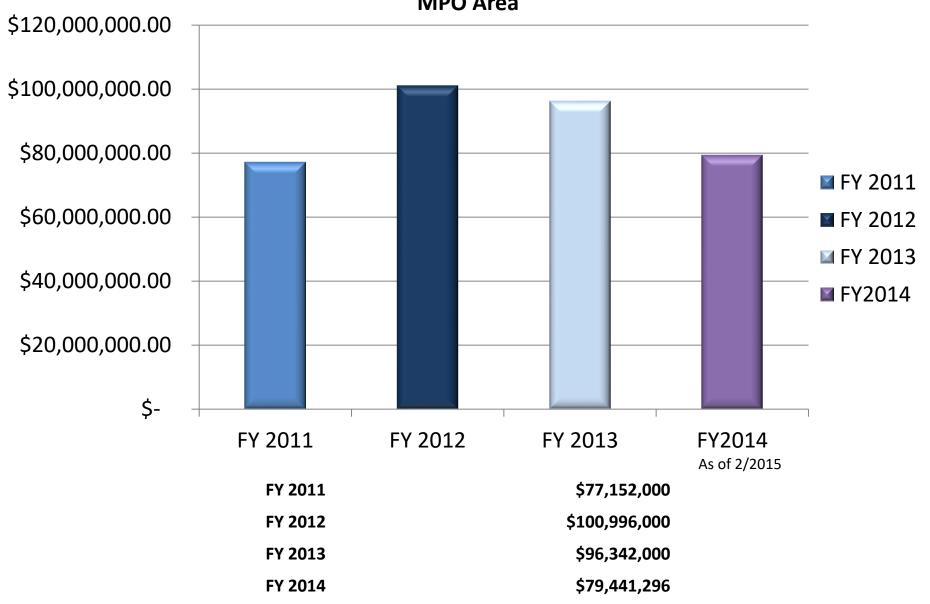
GVMC MPO

Transportation Planning Activities

- In FY2014 GVMC Maintained and Amended the FY 2014-2017 Transportation Improvement Program (TIP)
- GVMC Developed and Approved the Regional Non-Motorized Plan
- GVMC Updated the MPO Safety Plan
- GVMC Updated the Congestion Management Process Document
- GVMC Updated the Travel Demand Model
- GVMC Concluded Another Clean Air Action Outreach Program.
- GVMC Began Working on the Grand Rapids Downtown Traffic Circulation Study
- GVMC Completed the MPO/TMA Federal Certification Process
- GVMC Surveyed Pavement Condition for:
 - The GVMC Federal Aid System
 - The local Non-Federal Aid System for Grand Rapids, East Grand Rapids, Kentwood, Grandville, Hudsonville, Walker, Lowell, Rockford, Cedar Springs, Melvindale, and Riverview.

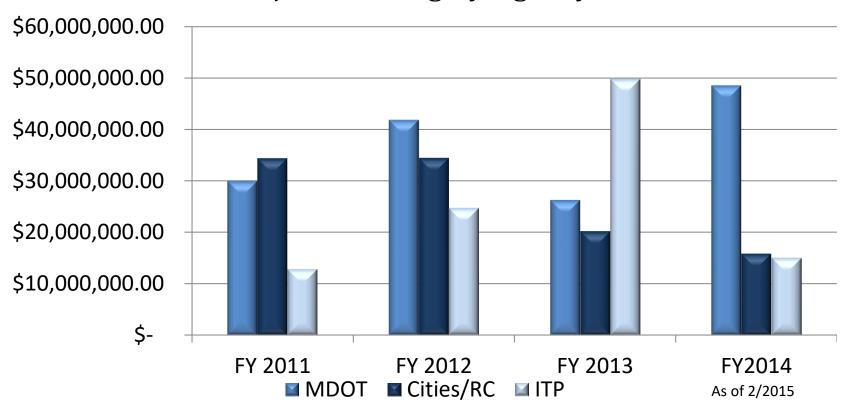
GVMC

Transportation Investment MPO Area





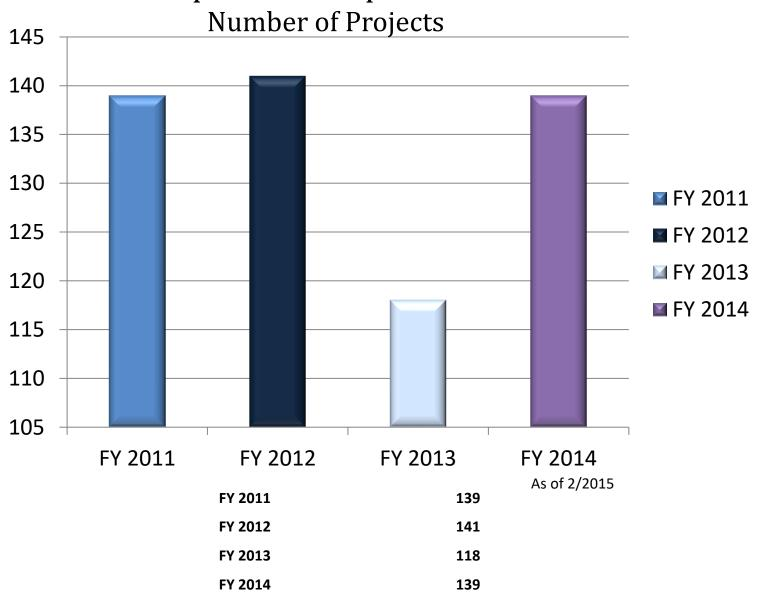
Project Funding By Agency



	MDOT	Cities/RC	ІТР
FY 2011	\$30,000,000	\$34,300,000	\$12,852,000
FY 2012	\$41,857,000	\$34,386,000	\$24,753,000
FY 2013	\$26,302,000	\$20,180,600	\$49,860,000
FY 2014	\$48,577,600	\$15,796,396	\$15,067,300



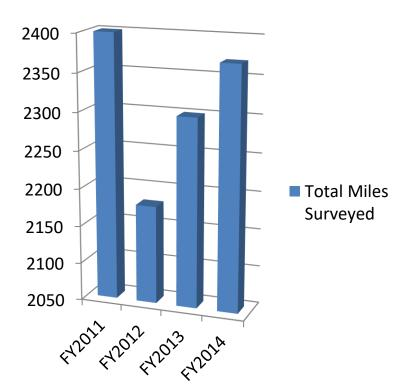
Transportation Improvements

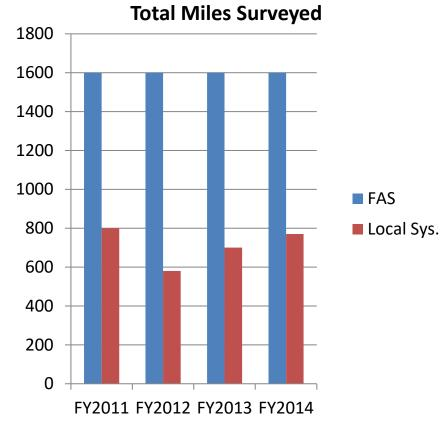




Pavement Condition Survey



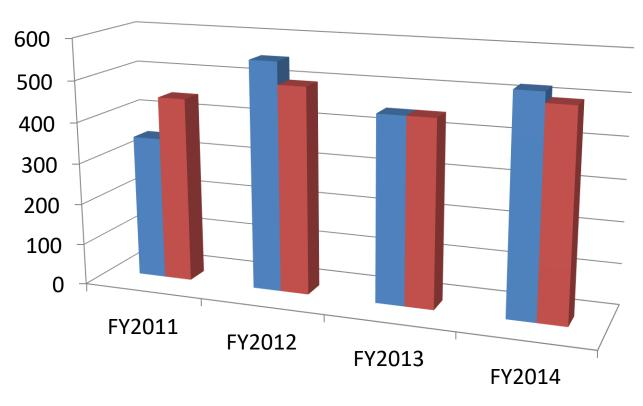




	Federal Aid System	Local System
FY 2011	1600	800
FY 2012	1600	580
FY 2013	1600	700
FY 2014	1600	770



Traffic Count Data Collection



■ MPO ■ Local Agencies

МРО	Cities/RC
348	450
554	500
450	450
525	500
	348 554 450





REGIONAL GEOGRAPHIC INFORMATION SYSTEM (REGIS)

A COLLABORATED AND SHARED SYSTEM



PROVIDING SERVICES AND DATA FROM OneGIS

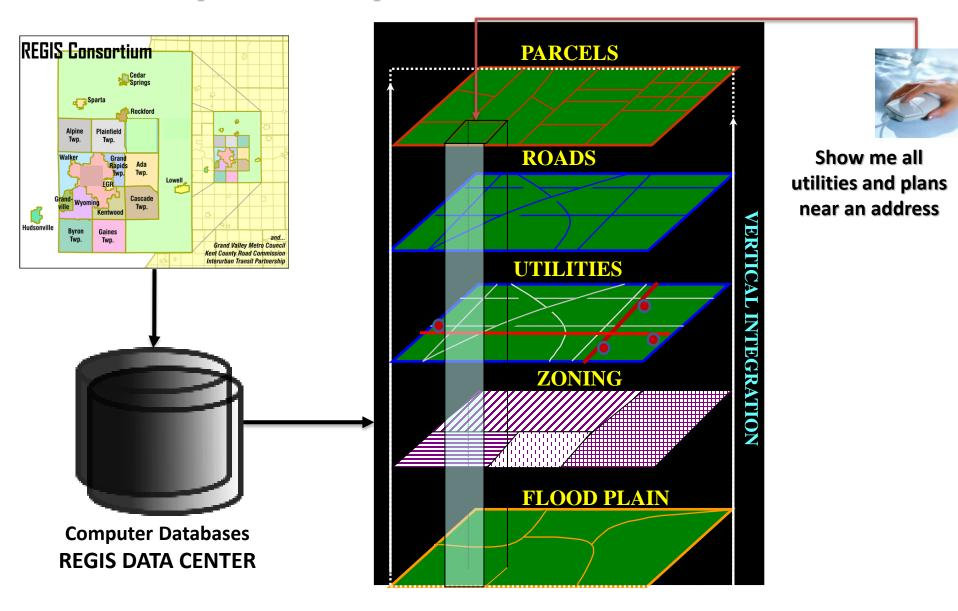








Expanded and Updated Various Data Sets





REGIS Service Portfolio



FY 2013-14 DATA

Data Updates and Quality Control

EDITING: 975 HRS.

Application Design
And Development
(Desktop, Internet,
Mobile)

Research, Analysis, Professional Services, Planning

1630 HRS. (approx.)

500+ Active Users

A Single Reliable GIS Infrastructure

24x7

SYSTEM AVAILABILITY

(from anywhere, anytime)

(System, Network, and Database Administration)

Proactive Approach

GIS for day-to-day operations and LT planning

Multi-level Training Program

11 DISTINCT CLASSES

48 TRAINING SESSIONS

Custom Mapping

388 HRS. (approx.)

Help Desk & Technical Support

481 CALLS





Other REGIS Services

Public and Private:

- GIS Mapping Website (Core data layers and tools)
- Charges for services(\$)
 (Data sales and professional services)

- Access to REGIS system (Members' authorized consultants)
- Associate membership (\$)
- REGIS Training for Private Sector (\$)

FY 13-14: 26 AGREEMENTS

FY 13-14: \$36,919





Current Resources

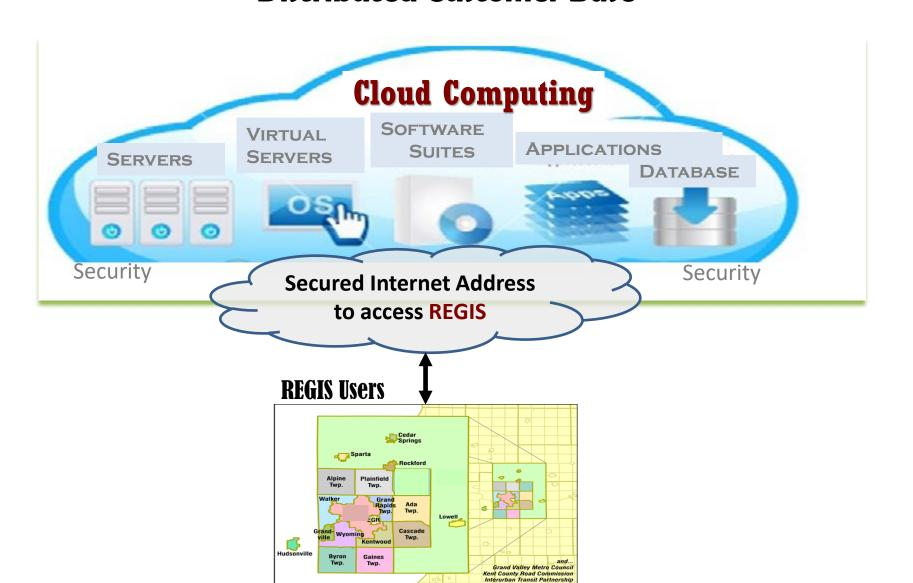
FY 2014-15 Budget: \$848,567

Staffing Model: 4 Full-Time and 2-Part Time





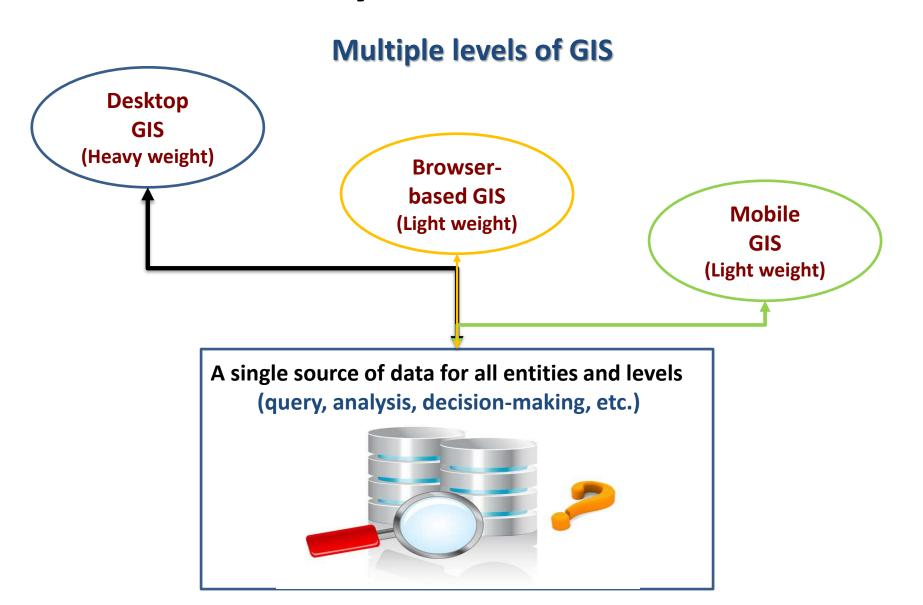
Effectively Delivered Services to a Geographically Distributed Customer Base







Service Delivery to a Diverse Customer Base





Strategic Emphasis On: "Light-weight GIS"





eREGIS

(One Stop Shop for all REGIS Applications)

(For REGIS Members Only)

** The 2014 Pictometry Imagery is now available through the Pictometry

Extension of AxcMap. **

Parcel Finder

Locate parcel information by searching PPN, address, or taxpayer name. Includes sales and tax information on a parcel. Mailing labels and buffering tools available.

Street Index

Locate roads within Kent County. Search by cross street and interactively indentify information on roads.

Census Mapping

Demographic information centered on 2010 census. Some spatial data layers available are population, education, and poverty line. Search allows for zooming in on an area of interest using, arcel criteria.

Zoning Finder

Provides zoning information broken down by community, also provides a corresponding legend each community to reference zoning codes. Mailing labels and buffering tools available.

Utilities Finder

Data for sanitary, storm, and water utilities. Searc, mains by diameter, material, year installed, etc. \$110 included REP. P.

Park and Building Finder

ocate parks, golf courses and buildings by name or community.

Planned Land Use

Provides information on local and regional planned land use.

Search either by local or regional codes of a particular community.

es Analys

Ger at comparible sales information for properties based in alles price amber of bedrooms, square footage, acreage, year built and sale date

Sales Ratio

Classify properties based on their Sales Ratio, which is a ratio of the cyclent or previous SEV and the market sale price

Cemetery Finder

Locate cemetery and burial sites by searching for cemetery, deceased, grave status or owner name, or by interactively exploring the map

Brownfield Finder (Beta)

Provides information on Brownfield.

Planning Finder (Beta)

A combination of Parcel, Park, Landuse, and Zoning Finders

Report a Bug

Whats New

Training Classes

Reset Password

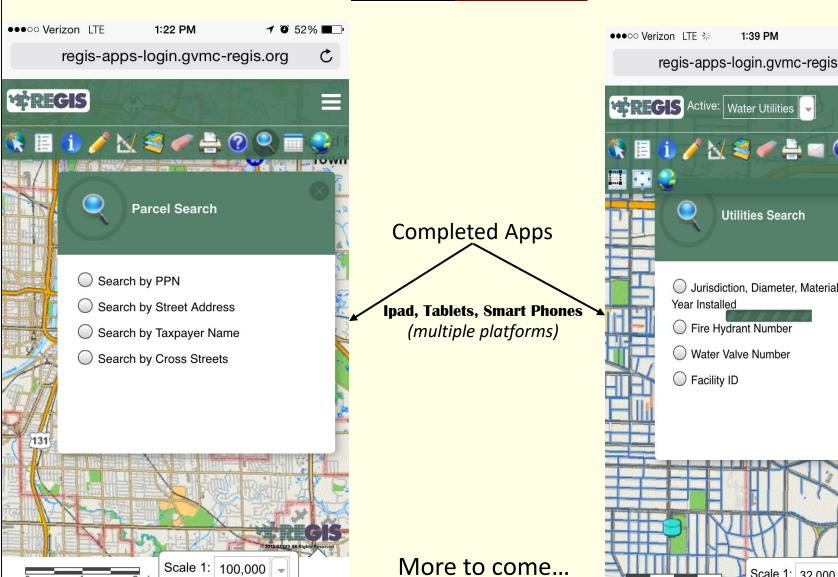
REGIS Help Desk & Support Center





Current Emphasis:

mobile REGIS



regis-apps-login.gvmc-regis.org Jurisdiction, Diameter, Material, Subtype,



REGIS Strategic Vision Initiative Committee Recommendations

12 Strategic Goals

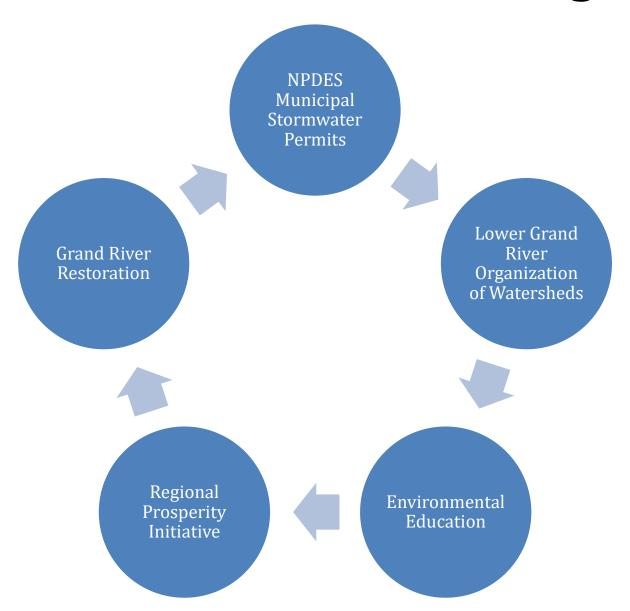
An Implementation Plan is Currently Underway



GVMC Environmental Programs



Environmental Programs





Environmental Program Staff



Bonnie Broadwater Stormwater Program Manager



Brian Zuber GVSU Graduate Assistant



Kendall College Photo Interns



NPDES Stormwater Program

- Kent & Ottawa Counties
- Focus on Permit Applications (Due 4/1/15)
 - ► 10 Cities
 - ➤ 2 Villages
 - ➤ 4 County Agencies
 - ➤ 4 Townships
 - ➤ 1 Public School System
 - ➤ 1 University-6 separate locations



average 150 pages each





NPDES Stormwater Program

- MDEQ accepts IDEP Alternative Approach
 - Reduced time and money for testing stormwater outfalls
- Permittees collaborating on Stormwater Ordinance
 - Presenting alternative approach to MDEQ
- ➤ Presented "Regional Collaboration" at Great Lakes HOW Conference
- GVSU joins regional program



Lower Grand River Organization of Watersheds

- > John Koches, GVSU-AWRI, elected Chair
- > GVSU Commits to Graduate Assistantship
- Completed 2015-2017 Strategic Plan

Healthy Watersheds

- Address Impaired Waters
- Advance Natural Connections
- Promote Sustainable Agriculture

Engaged Community

- Involve the Public
- Create Understanding of Watershed in Community

Robust Organization

- Secure Sustainable Revenue
- Strengthen Board

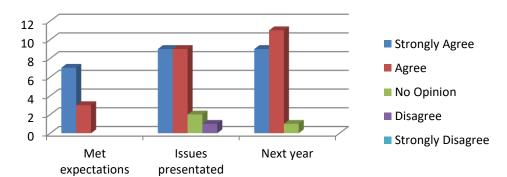








David Allan, Office of the Great Lakes, presents at 2014 Grand River Forum at the Grand Rapids Public Museum





2015 Spring Forum Friday, May 1, 2015 8:30 am-11:30 am Downtown Market



Environmental Education

Groundswell Program

- Kent Innovation High 5k Run for the Blue, posters, Grand River rap recording
- New Branches Charter Academy ArtPrize entries for storm drain paintings
- Forest Hills Public Schools, Grand Rapids Montessori and CA Frost Environmental Academy

Grand Rapids Public Museum

- Science, Technology, Engineering and Math (STEM) event
- Youth Watershed Exhibit Team
- Hosted LGROW 2014 Spring Forum

Public Awareness & Marketing/Public Education Plan Committee

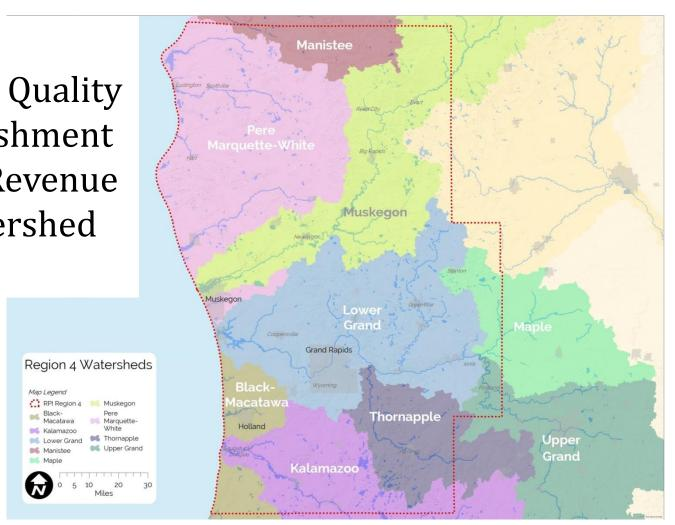
- Booths at Farmers' Markets
- Presentations to numerous groups and several events
- August 9, 2015 WhiteCaps Sponsorship Game, "Clean Air, Clean Water" -Coordinating with GVMC Clean Air Action



Regional Prosperity Initiative

Protecting Lake
Michigan Water Quality
through Establishment
of a Dedicated Revenue
Stream for Watershed
Management

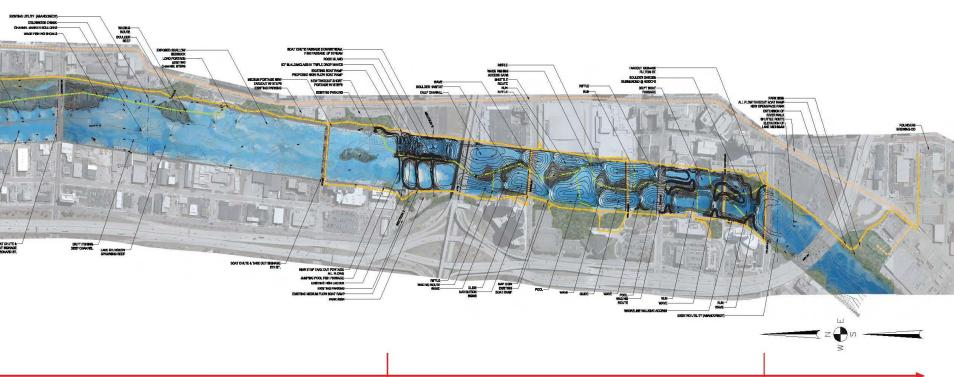
Voted #2 Priority for Region 4





Grand River Restoration Project

- Securing Funding
- Establishing long-term organizational structure
- Providing regional leadership





Funding

Agencies Awarding Grants:

- Michigan Department of Environmental Quality
- US Environmental Protection Agency
- US Fish and Wildlife Service
- MiCorps
- Local Foundations

Municipalities in Regional Stormwater Program (MS4s)

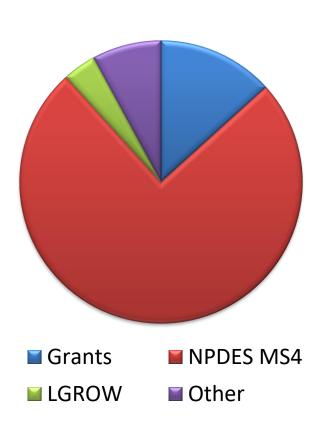
22 Permittees in Kent and Ottawa Counties

LGROW Memberships

Increased 200% from 2012

Other Programs

 Partnerships with Grand River Whitewater, West Michigan Sustainable Business Forum, Healthy Waters Rural Pride





Grand Valley Metropolitan Council

Annual Report 2014



