APPENDIX B: PUBLIC INVOLVEMENT AND SUMMARY OF PUBLIC COMMENT

This appendix contains all the documentation for the public participation for the FY2020–2023 TIP.

GVMC staff forwarded all public comments regarding specific projects to the relevant jurisdictions and the technical and policy committee members. GVMC staff received 16 phone calls from the public involvement process. When necessary, staff provided individuals with contact information to individual jurisdictions if they had specific questions that staff were not able to answer.

From: Laurel Joseph

Sent: Tuesday, March 19, 2019 1:50 PM

To:

Subject: RE: Ivanrest Improvements

Hi Gerd,

Thanks so much for taking the time to review the draft project list for the 2020-2023 TIP, and for providing your feedback. I don't have all the details on the exact engineering and design for this project – all I have is that it is a resurfacing project – but your comments and concerns will be provided to the local jurisdiction responsible for construction of this project, in this case the City of Grandville, for their review as part of the TIP development process. I will be forwarding your email to Grandville momentarily and asking them to reach out to you to address your questions/concerns. Your feedback will also be listed in an appendix of the TIP document.

Please let me know if you have additional feedback/questions. Thanks again for participating in this process!

Laurel Joseph, AICP Transportation Planner Grand Valley Metro Council 678 Front Ave NW, Suite 200 Grand Rapids, MI 49504 616.776.7610 laurel.joseph@gvmc.org

From:

Sent: Wednesday, March 13, 2019 10:42 AM **To:** Laurel Joseph <laurel.joseph@gvmc.org>

Subject: Ivanrest Improvements

I live off Ivanrest in Grandville and work on the corner of Ivanrest and Prairie.

I have heard there are plans to put a bike lane and a left turn lane in on this road. I think currently, there is too much traffic for that configuration. There are plenty of trucks, particularly since West Michigan CDL uses this road as a training route. I do not see any reason for truck traffic to come down Ivanrest. It is a very suburban and residential road, for the most part. Trucks over a certain weight should be banned.

I bicycle and drive down this road all the time. Feel free to call for more input.

Gerd R. Hansma, CFP®,CLU,ChFC,RHU,REBC,ChHC,CASL,LUTCF,LIC *Hansma Agency*Insurance & Benefit Design
3181 Prairie St. SW, Ste. 103
Grandville, MI 49418

Grandville, IVII 40-

www.HansmaAgency.com

From: Laurel Joseph

Sent: Friday, March 15, 2019 1:57 PM

To:

Subject: RE: Form Submission - New Form

Hi Michael,

Thank you so much for taking the time to review the draft 2020-2023 transportation improvement program project list and providing your feedback. Your comments will be shared with the local jurisdiction responsible for construction of the project – in this case the City of Grand Rapids – for their review as part of the TIP development process. Your feedback will also be listed in an appendix in the TIP document.

Thanks again for your participation in this process!

Laurel Joseph, AICP Transportation Planner Grand Valley Metro Council 678 Front Ave NW, Suite 200 Grand Rapids, MI 49504 616.776.7610 laurel.joseph@gvmc.org

From: Andrea Faber

Sent: Thursday, March 14, 2019 11:36 AM
To: Laurel Joseph < laurel.joseph@gvmc.org>
Subject: FW: Form Submission - New Form

From: Squarespace [mailto:no-reply@squarespace.info]

Sent: Wednesday, March 13, 2019 12:27 PM

To: Andrea Faber

Subject: Form Submission - New Form

Name: Michael Lown

Company: Diocese of Grand Rapids

Email Address:

Comment: I am concerned about the Division Ave reconstruction project slated for this summer between Wealthy Ave & Cherry St. While I am very supportive of bump outs to reduce the distance a pedestrian has to walk in the street I have not seen where the bump outs will be on the east side of the street at Goodrich Street. If the bump out is on the south side of Goodrich you will be creating additional traffic and pedestrian endangerment because at the end of the school day, Catholic Central parents line up and stack onto the east side should of Division north of Wealthy St in front of Cathedral Square before turning east onto Goodrich. A bump

out on the south side will require those vehicles to turn back into the traffic lane on northbound Division in order to simply make the turn onto Goodrich.

Would you like to be added to our consultation list?: No

Would you like to be added to our public involvement list?: No

(Sent via Grand Valley Metro Council)

From: Laurel Joseph

Sent: Friday, March 15, 2019 11:45 AM

To: 'holly orians' **Subject:** RE: TIP Comment

Hi Holly,

Thank you so much for providing your feedback on the draft TIP project list – construction season can definitely be a tricky time to get around the region. Your comments will be reviewed by the local jurisdictions as part of the TIP development process and will be included in an appendix in the TIP document as well.

Thanks again!

Laurel Joseph, AICP Transportation Planner Grand Valley Metro Council 678 Front Ave NW, Suite 200 Grand Rapids, MI 49504 616.776.7610 laurel.joseph@gvmc.org

From: holly orians

Sent: Wednesday, March 13, 2019 5:36 PM **To:** Laurel Joseph <laurel.joseph@gvmc.org>

Subject: TIP Comment

Hi there

I viewed all the projects that are proposed-and that it a lot of work. My concern is the city will just be one big construction zone like last summer especially if this is happening when the 196/Beltline project is also happening. It is already difficult enough to get around the city and surrounding areas when summer is here-it takes away from my family enjoying downtown-I just stay away and spend my money outside of Grand Rapids because I can't access where I want to go.

I understand the need for construction, but all at once and all summer is just too much!

Thanks

Holly Orians

Collindale resident

From: Laurel Joseph

Sent: Friday, March 15, 2019 1:37 PM

To: 'Eric P Simone'

Subject: RE: GVMC Construction feedback

Hi Eric,

Thank you so much for taking the time to provide your feedback on the draft 2020-2023 transportation improvement program. Your comments will be passed along to and reviewed by the local jurisdictions/agencies responsible for the construction of the projects as part of the TIP development process – in the case of the project you are referring to, that will be MDOT. Your feedback will also be included in an appendix in the TIP document.

Thanks again!

Laurel Joseph, AICP Transportation Planner Grand Valley Metro Council 678 Front Ave NW, Suite 200 Grand Rapids, MI 49504 616.776.7610 laurel.joseph@gvmc.org

From: Eric P Simone

Sent: Thursday, March 14, 2019 11:19 AM
To: Laurel Joseph < laurel.joseph@gvmc.org>
Subject: GVMC Construction feedback

Good morning Laurel,

Today, I received a postcard in the mail informing me that I should review construction plans and provide feedback with any concerns no later than March 20, 2019. I am writing today to convey the following concerns:

- I purchased my home located at 38 E Beltline Ave SE, Grand Rapids MI 49506 in September of 2013. I am very fond of my home, and despite what others may think at times, the location is ideal. At certain times in the past, there has been construction done on the Beltline during the late hours of the night-anywhere from 11am all the way to 3 or 4am the next morning! The incredibly loud noise of putting saw blades through concrete, repaving, beeping from machinery, etc, contributed to a severe lack of sleep whenever this occurred. As the significant other and I go to work early each morning (leaving around 5:30am or 7:00am in my case), I cannot fathom having this continue for any extended duration of time. I understand it is a busy road, however, construction should be done during daytime hours that are not peak traffic times (morning/evening rush) and not overnight when working next to residential areas.
- If you are redoing the road directly in front of my home as outlined on the map, the access road has a curb immediately in front of the driveway to my house that needs to be ground down similar to the entrance into my neighbors' driveways. I have to use theirs currently in order to not destroy and have to replace my tie-rods / sway bar on a regular basis... Could this note be added to the construction please?

To clarify- in front of my house, there are two lanes, a right turn lane, and then the access road separated from the street by a curb. The mail vehicle and garbage vehicle use this in addition to residents to access their homes.

I appreciate you taking the time to hear out my thoughts on this, and hope to hear something back from you soon.

Thank you, Eric Simone Director of Orientation | Marketing & Events Ferris State University

From: Debra Sportel

Sent: Sunday, March 17, 2019 5:26 PM

To: Laurel Joseph Subject: Re: Allseason

Thank you very much for your prompt reply and the concise description of what all season means.

Sent from my iPad

```
> On Mar 15, 2019, at 1:51 PM, Laurel Joseph < laurel.joseph@gvmc.org> wrote: >
```

> Hi Rand,

>

> Thanks so much for your question and for taking the time to review the draft project list for the 2020-2023 transportation improvement program. I spoke with the Kent County Road Commission about the term all season and they told me that it has to do with the legal loads that are allowed to be carried on the roads (for trucking I imagine). When a road is not built to all season specifications, trucks have to reduce their load by 30% to drive on it, especially during this thawing time to not cause damage to the roadway. When water comes up through cracks in the road during the spring, that indicates freezing has happened directly below the surface, which can increase the damage the freeze/thaw cycle can have on the pavement. To get it up to all season standards, the road commission will increase the drainage under the road to help ensure that no freezing is happening directly below the surface. They also typically add a 4ft paved shoulder, which doesn't impact drainage, but does provide for easier maintenance of the road and provide some consideration for bicycles/pedestrians.

>

> I hope this helps answer your question. Thanks again for reaching out!

>

- > Laurel Joseph, AICP
- > Transportation Planner
- > Grand Valley Metro Council
- > 678 Front Ave NW, Suite 200
- > Grand Rapids, MI 49504
- > 616.776.7610
- > laurel.joseph@gvmc.org

>

- > -----Original Message-----
- > From: Debra Sportel
- > Sent: Thursday, March 14, 2019 9:10 AM
- > To: Andrea Faber
- > Subject: Allseason

>

- > Just curious what the term allseason refers to for 84th Street between Breton an Hanna Lake.
- > I didn't see a glossary of terms wig h would define that term.
- >
- > Thanks,

>

> Rand Sportel

>

> Sent from my iPad

From: Laurel Joseph

Sent: Friday, March 15, 2019 2:01 PM

To:

Subject: RE: Form Submission - New Form

Hi Mitri,

Thank you so much for taking the time to review the draft 2020-2023 transportation improvement program project list and providing your feedback. Your comments will be shared with the local jurisdiction responsible for construction of the project – in this case the City of Grand Rapids – for their review as part of the TIP development process. Your feedback will also be listed in an appendix in the TIP document.

Thanks again for your participation in this process!

Laurel Joseph, AICP Transportation Planner Grand Valley Metro Council 678 Front Ave NW, Suite 200 Grand Rapids, MI 49504 616.776.7610 laurel.joseph@gvmc.org

From: Squarespace [mailto:no-reply@squarespace.info]

Sent: Thursday, March 14, 2019 4:32 PM

To: Andrea Faber

Subject: Form Submission - New Form

Name: Mitri Zainea

Company: retired elementary principal

Email Address:

Comment: Regarding resurfacing Collindale Ave NW between Leonard and Lake Michigan, this is sorely needed. I suggest widening the road in order to accomodate bicycles and pedestrians on both sides. Even though it is very dangerous to walk on the side of the road people still do it. I hope widening this road will be taken into consideration.

Would you like to be added to our consultation list?: Yes

Would you like to be added to our public involvement list?: Yes

(Sent via Grand Valley Metro Council)

From: Laurel Joseph

Sent:Friday, March 15, 2019 2:06 PMTo:'Dawn Staskievitz-Cantley'Subject:RE: TIP - 44th Street

Hi Dawn,

Thank you so much for taking the time to review the draft 2020-2023 transportation improvement program project list and providing your feedback. I believe there is usually a plan in place to allow continued access for residents/visitors during construction either with temporary lane markings or other means, but your comments will be shared with the local jurisdiction responsible for construction of the project – in this case the City of Kentwood – for their review as part of the TIP development process. Your feedback will also be listed in an appendix in the TIP document.

Thanks again for your participation in this process!

Laurel Joseph, AICP Transportation Planner Grand Valley Metro Council 678 Front Ave NW, Suite 200 Grand Rapids, MI 49504 616.776.7610 laurel.joseph@gvmc.org

From: Dawn Staskievitz-Cantley

Sent: Friday, March 15, 2019 8:41 AM

To: Laurel Joseph laurel.joseph@gvmc.org

Subject: TIP - 44th Street

Good morning,

I just have one question about the TIP on 44th street between Shaefer and Breton, how are the people that live in Cobblestone at the Ravines supposed to get out of our subdivision? There is only one exit and it is on 44th street, we can only go one way...west with no access to be able to cross over to the east bound lanes. We will be trapped when construction is being done on the west bound lanes.

Thank you!

Dawn R Staskievitz-Cantley

Controller Pratt Industries Grand Rapids This e-mail message and all attachments transmitted with it may contain confidential and proprietary information intended solely for the use of the addressee. If the reader of this message is not the intended recipient, please delete this message from your system and avoid any dissemination, distribution, copying, or any other use of this message or its attachments. If you are not the intended recipient, please notify the sender immediately by electronic mail.

From: Laurel Joseph

Sent: Friday, March 15, 2019 2:13 PM

To: 'Gary Elve' **Subject:** RE: Sunset Hills

Hi Gary,

Thanks so much for reaching out. It looks like the project that might be closest to you is a resurfacing project on Leonard Street from Kinney to Remembrance. This project is currently on the illustrative list, which means that no funding is tied to it currently, but that it is a priority should additional funding become available during 2020-2023.

Your comments will be shared with the local jurisdictions for their review as part of the TIP development process. Your feedback will also be listed in an appendix in the TIP document.

Thanks again for your participation in this process!

Laurel Joseph, AICP Transportation Planner Grand Valley Metro Council 678 Front Ave NW, Suite 200 Grand Rapids, MI 49504 616.776.7610 laurel.joseph@gvmc.org

From: Gary Elve

Sent: Friday, March 15, 2019 9:33 AM **To:** Laurel Joseph < laurel.joseph@gvmc.org>

Subject: Sunset Hills

I recived a notice from gymc on work that will take place in the future, I live on Sunset Hills N.W. Could you tell me whats going to happen?

Gary Elve

From: Laurel Joseph

Sent: Friday, March 15, 2019 2:26 PM

To: 'Greg Downer'

Subject: RE: TIP Projects Between 2020-2023

Hi Greg,

Thank you so much for taking the time to review the draft 2020-2023 transportation improvement program project list and for providing your feedback. The projects listed on the illustrative list you are referring to do not currently have funding attached to them due to financial constraints of the program, but are listed as priorities (with their estimated costs) if additional funds become available during 2020-2023 that would allow additional projects to be added to the TIP.

Your comments will be shared with the local jurisdictions for their review as part of the TIP development process, and your feedback will also be listed in an appendix in the TIP document.

Thanks again for your participation in this process!

Laurel Joseph, AICP Transportation Planner Grand Valley Metro Council 678 Front Ave NW, Suite 200 Grand Rapids, MI 49504 616.776.7610 laurel.joseph@gvmc.org

From: Greg Downer

Sent: Friday, March 15, 2019 11:33 AM
To: Laurel Joseph < laurel.joseph@gvmc.org>
Subject: TIP Projects Between 2020-2023

Ms. Joseph, thank you for the notification regarding the above subject item. I've downloaded and read all the attachments found on the GVMC website.

Of special interest to me was the section labelled "STP-Urban Pool of Projects Unfunded" found in Item V: Attachment C. The first 3 ½ pages of the Attachment is of particular importance because it addresses the streets I travel on every day, many of which are in desperate need of repair.

Can you clarify, is this a wish list of projects (thus the reference to being unfunded), or as the attachment suggests, have funds been allocated? There are two column one labelled as "Federal/State" and one labelled "Non-Fed" that have dollar figures associated with each line item which would lead one to believe funds have been allocated.

Thank you for your time.

Gregory Downer

From: Laurel Joseph

Sent: Wednesday, March 20, 2019 1:25 PM

To: 'Jefferson Seaver' **Subject:** RE: TIP Projects

Gotcha. Well, thank you for participating in this process. Feel free to reach out any time.

Laurel Joseph, AICP Transportation Planner Grand Valley Metro Council 678 Front Ave NW, Suite 200 Grand Rapids, MI 49504 616.776.7610 laurel.joseph@gvmc.org

From: Jefferson Seaver

Sent: Wednesday, March 20, 2019 12:48 PM **To:** Laurel Joseph <laurel.joseph@gvmc.org>

Subject: Re: TIP Projects

Since it sounds unlikely that there will be work done directly in front of our building during the time frame, I doubt there is anything for me to weigh in on. It sounds like we'll still be able to get in and out of our driveway from the West.



On Mar 20, 2019, at 8:32 AM, Laurel Joseph < laurel.joseph@gvmc.org> wrote:

Hi Jeff,

It's hard to say – the current federal transportation funding bill will be up for reauthorization in 2020, I believe, so it really depends on what the feds do. If they increase transportation funding, we might have more to work with, but if they don't it will probably be unlikely we'll have extra funds available for illustrative list projects. However, it also potentially depends on what happens with other City of GR projects; if one of their programmed projects runs into a snag that would delay it from moving forward, they might propose to switch it out with something on the illustrative list. If you'd like to talk to someone from the City directly about this, there should be someone available at our public meeting for the draft TIP project list next Monday, March 25 at 5:30p at Rapid Central Station.

Laurel Joseph, AICP Transportation Planner Grand Valley Metro Council 678 Front Ave NW, Suite 200 Grand Rapids, MI 49504 616.776.7610 laurel.joseph@gvmc.org

From: Jefferson Seaver

Sent: Tuesday, March 19, 2019 4:59 PM **To:** Laurel Joseph < laurel.joseph@gvmc.org>

Subject: Re: TIP Projects

What is the likelihood of funds being available for the part of Wealthy west of Ethel within the 2020-2023 period? High, medium, low, very unlikely?



On Mar 19, 2019, at 1:21 PM, Laurel Joseph < <u>laurel.joseph@gvmc.org</u>> wrote:

Hi Jeff,

Thanks so much for taking the time to review the draft 2020-2023 TIP project list, and for reaching out. Yes, there is a proposed 2023 project to reconstruct Wealthy Street from Ethel to the east city limit. The other parts of Wealthy that show up on the illustrative list do not currently have dedicated funding associated with them due to the financial constraints of the program, but are listed as priorities if additional funding becomes available during the 2020-2023 time period.

Thanks again for your feedback. Your comments will be reviewed by the local jurisdictions as part of the TIP development process and will also be listed in an appendix in the TIP document.

Please let me know if you have any additional questions/comments.

Thanks,

Laurel Joseph, AICP Transportation Planner Grand Valley Metro Council 678 Front Ave NW, Suite 200 Grand Rapids, MI 49504 616.776.7610

laurel.joseph@gvmc.org

From: Andrea Faber

Sent: Tuesday, March 19, 2019 10:36 AM **To:** Laurel Joseph < laurel.joseph@gvmc.org>

Subject: FW: TIP Projects

From: Jefferson Seaver

Sent: Monday, March 18, 2019 2:47 PM
To: Andrea Faber andrea.faber@gvmc.org

Subject: TIP Projects

Hi Andrea,

I received a postcard mailer about a TIP hearing. My business is at

I see that there is a project listed in the Draft project list for Wealthy Street between Ethel and ECL which I assume is the East Grand Rapids city line. Sections of Wealthy that are west of Ethel are shown as gray on the TIP map and that stretch is in the Illustrative Projects doc. Does being in the Illustrative Projects doc mean that the sections of Wealthy that are west of Ethel won't be address in the the 2020-2023 time frame?

Thanks for your help.

Jeff



From: Laurel Joseph

Sent: Thursday, March 21, 2019 8:29 AM

To: 'Mitchell Bart'

Subject: RE: Division Ave Construction Wealthy/Cherry

Hi Mitch,

Thank you so much for taking the time to review the draft 2020-2023 transportation improvement program project list and providing your feedback. Your comments/concerns will be shared with the local jurisdiction responsible for construction of the project – in this case the City of Grand Rapids – for their review as part of the TIP development process. Your feedback will also be listed in an appendix in the TIP document.

Thanks again for your participation in this process!

Laurel Joseph, AICP Transportation Planner Grand Valley Metro Council 678 Front Ave NW, Suite 200 Grand Rapids, MI 49504 616.776.7610 laurel.joseph@gvmc.org

From: Mitchell Bart

Sent: Wednesday, March 20, 2019 8:49 AM
To: Laurel Joseph < laurel.joseph@gvmc.org>
Subject: Division Ave Construction Wealthy/Cherry

Laurel,

I think the overall plan for Division Ave. is good, I am concerned about the corner of Division and Goodrich. Catholic Central parents line up and stack on the east side curb line of Division - North of Wealthy St in front of Cathedral Square before turning East onto Goodrich. The attached plan map has both a bump out and a median which will require those vehicles to pull back into the traffic lane on Northbound Division in order to simply make the turn onto Goodrich. I think this will create a pinch point and much more additional congestion at that corner. I wonder if the bump out on the SE corner of Division/Goodrich could be eliminated?

Thanks for your consideration.

Mitch Bart

Mitch Bart | Facilities Manager

Catholic Diocese of Grand Rapids | Cathedral Square Center 360 Division Ave. S. | Grand Rapids, MI 49503

GRdiocese.org | Facebook | Twitter | YouTube

We are excited to announce that we have officially transitioned from DioceseofGrandRapids.org to GRdiocese.org! Please visit our new website and make note that my email address has been updated to reflect this change.

From: Dan Green

Sent: Wednesday, April 10, 2019 1:34 PM

To: Laurel Joseph

Subject: RE: TIP 2020 - 2023 Comment

Thank you for the explanation. Take care.

Dan Green Chief Planning Officer

Nottawaseppi Huron Band of the Potawatomi

From: Laurel Joseph [mailto:laurel.joseph@gvmc.org]

Sent: Wednesday, April 10, 2019 12:46 PM

To: Dan Green
Subject: RE: TIP 2020 - 2023 Comment

Dan,

Moving a project from the illustrative list to the programmed TIP list involves the local jurisdiction making a formal request including the source of the funds for the project and year they'd like it to be programmed. This will be processed as a proposed amendment to the TIP that would require review and recommendation by the Technical Committee and approval of the Policy Committee before it is submitted for federal approval. The public involvement process for these types of amendments involves a web posting with the Committee meeting agendas and an opportunity for public comment at each of the Committee meetings.

Based on a follow up response I got from the City when I sent them your comments, it does appear this project is a high priority for them if funding comes through.

Thanks again for reaching out.

Laurel Joseph, AICP Transportation Planner Grand Valley Metro Council 678 Front Ave NW, Suite 200 Grand Rapids, MI 49504 616.776.7610 laurel.joseph@gvmc.org

From: Dan Green

Sent: Tuesday, April 9, 2019 3:35 PM

To: Laurel Joseph < laurel.joseph@gvmc.org Subject: RE: TIP 2020 - 2023 Comment

Laurel – I appreciate the response. As a follow-up, can you tell me what the process is for a road project to moved out of the illustrative list and onto the "main" list. Obviously my fear is that budgets will never support illustrative list projects. Thank you for your time.

Dan Green Chief Planning Officer Nottawaseppi Huron Band of the Potawatomi

From: Laurel Joseph [mailto:laurel.joseph@gvmc.org]

Sent: Tuesday, April 9, 2019 1:33 PM
To: Dan Green
Subject: RE: TIP 2020 - 2023 Comment

Dan,

Thank you so much for taking the time to review the draft FY2020-2023 TIP proposed project list and providing your feedback. It looks like the project you are referring to is currently listed on the illustrative list, which means it does not have any funding currently attached to it, but is listed as a priority should additional funds become available during 2020-2023 that would allow additional projects to be added to the TIP.

Your comments will be shared with the local jurisdictions, including the City of Grand Rapids, for their review as part of the TIP development process. Your feedback will also be listed in an appendix in the TIP document.

Thanks again for your participation in this process!

Laurel Joseph, AICP Transportation Planner Grand Valley Metro Council 678 Front Ave NW, Suite 200 Grand Rapids, MI 49504 616.776.7610 laurel.joseph@gvmc.org

From: Dan Green

Sent: Tuesday, April 09, 2019 9:53 AM

To: Andrea Faber

Subject: TIP 2020 - 2023 Comment

Importance: High

Grand Valley Metropolitan Council Attn: Andrea Faber 678 Front Ave., N.W., Suite 200 Grand Rapids, MI 49504

Dear Ms. Faber -

During the previous TIP process I submitted my support for the State Street (Madison to Lafayette) reconstruction. I will again restate my support for this project to be moved up on the priority list. Growth and improvements have taken place in the form of businesses, and living space along this corridor. This has created more vehicular traffic as well as more pedestrian traffic. The PASER rating (n=4) is a generous rating and clearly shows the conditional deficiency of this roadway. This project received some momentum in the designing, public input process, etc. a few years ago but did not move forward. Please reconsider the volume of traffic, volume of pedestrians, and the condition of this roadway and include this project in the very next phase of reconstruction.

Thank you for your time,

Dan Green | Chief Planning Officer

NOTTAWASEPPI HURON BAND OF THE POTAWATOMI

Pine Creek Indian Reservation 1485 Mno-Bmadzewen Way Fulton, MI 49052

www.nhbpi.com



Please consider the environment before printing this email. This message has been prepared on resources owned by the Nottawaseppi Huron Band of the Potawatomi located in the State of Michigan. It is subject to the Electronic Communications Policy of Nottawaseppi Huron Band of the Potawatomi. This communication may contain confidential (including "protected health information" as defined by HIPAA) or legally privileged information intended for the sole use of the designated recipient(s). If you are not the intended recipient, please notify the sender immediately by reply e-mail and delete all copies of this communication and attachments without reading or saving them. If you are not the named addressee you are notified that disclosing, disseminating, copying, distributing or taking any action in reliance on the contents of this information is strictly prohibited.

From: Laurel Joseph

Sent: Friday, April 12, 2019 2:38 PM

To: Brian Cahoon Subject: RE: Input

Brian,

Thank you so much for taking the time to review the draft FY2020-2023 TIP proposed project list and providing your feedback. It looks like the street you are referring to is not on the federal aid network, which means is it not eligible for federal transportation funds, and therefore, would not likely be part of our regional transportation improvement program. This street could be improved with local funds though, so I'll forward your comments on to the City of Grand Rapids for their review and consideration. Your feedback will also be documented in an appendix of the TIP document.

Thanks again for your participation in this process!

Laurel Joseph, AICP Transportation Planner Grand Valley Metro Council 678 Front Ave NW, Suite 200 Grand Rapids, MI 49504 616.776.7610 laurel.joseph@gvmc.org

From: Brian Cahoon

Sent: Friday, April 12, 2019 1:37 PM

To: Laurel Joseph < laurel.joseph@gvmc.org>

Subject: Input

Hi, I'd received a postcard with projects. I'd like to suggest reviewing the condition of Godwin Ave SE between burton to Griswold. The road surface is washing away, nearly all surface near curbs is gone. Please consider. Thanks, BC

From: Laurel Joseph

Sent: Monday, April 15, 2019 9:50 AM

To: Robert Johnson

Subject: RE: M-57 Proposed Passing Lanes

Bob,

Thanks so much for taking the time to review the draft project list for the FY2020-2023 TIP and providing your feedback. I will forward your comments to MDOT for their review and consideration as part of the TIP development process and ask them to follow up with you. Your comments will also be included in an appendix in the TIP document.

Thank you again for participating in the process!

Laurel Joseph, AICP Transportation Planner Grand Valley Metro Council 678 Front Ave NW, Suite 200 Grand Rapids, MI 49504 616.776.7610 laurel.joseph@gvmc.org

From: Robert Johnson

Sent: Monday, April 15, 2019 9:27 AM **To:** Laurel Joseph subject: M-57 Proposed Passing Lanes

This letter concerns the proposed passing lanes on M-57 between U S 131 and Greenville. The distance between 131 and Greenville is 15-16 miles, it only takes 20-25 minutes to cross this section of road. What are passing lanes going to accomplish other than people speeding up and trying to pass each other at 75-80 mph then hitting the brakes at the end. Tractor-trailer and passenger vehicle speed limit is 55 mph, passing a tractortrailer is irrelevant since the speed limit is the same for all vehicles on this road. This isn't a highway where there is a difference in tractor-trailer and passenger vehicle speeds. If this is such a good idea why was the passing lane taken out west of Greenville? How is cross traffic from Berrigan, Farland, Redmond, and Ramsdell Rds. suppose to enter or cross M-57 if vehicles are passing each other at 75-80 mph? This will be more of a safety issue than what already might exist. This section of M-57 is one of the most shaded areas on the south side, which creates black ice conditions throughout this 2 mile stretch. There already are many slide offs through the winter in this area. What will happen when vehicles are trying to pass each other? According to GVMC Maps the Safety Deficiency Rating starts at Ramsdell and goes east, also Volume Over Capacity Rating starts at Ramsdell and goes east. If passing lanes are really needed it seems they should be constructed from Ramsdell eastward. Better flow of traffic can be achieved by installing longer deceleration lanes for right hand turns and pavement on dirt shoulders for left turns at crossroads. This would be far less costly than adding full lanes. Repairing existing roads that are in very poor to dangerous conditions might be more cost efficient. In closing passing lanes will create a far more dangerous safety issue than exists at present. It only takes 20-25 minutes to travel this 15-16 mile stretch of road. Most of the safety issues here are due to lack of patience and distracted driving (phone use).

Pass on to MDOT and feel free to contact on these issues.

Thank You,

From: Laurel Joseph

Sent: Wednesday, April 17, 2019 12:24 PM

To: K Comeaux

Subject: RE: Segwun Ave Road Project

Kirby,

Thank you so much for participating in this process and sending us your comments and concerns about this project. I will forward your email to the Road Commission for their review and follow up, and it will also be included in an appendix in the TIP document.

Thanks again!

Laurel Joseph, AICP Transportation Planner Grand Valley Metro Council 678 Front Ave NW, Suite 200 Grand Rapids, MI 49504 616.776.7610 laurel.joseph@gvmc.org

From: K Comeaux

Sent: Wednesday, April 17, 2019 11:49 AM

To: Laurel Joseph laurel.joseph@gvmc.org

Subject: Segwun Ave Road Project

Hello Laurel,

Recently we met and talked at the March 25 TIP meeting that you hosted downtown. As you had recommended, I put together some comments regarding the Segwun Ave project that has been proposed for next year (2020).

Over the last few years, we've had some conversations with the Road Commission when they've been out in Lowell taking care of road repair, etc., and as we understand it, they've said that the project on Segwun is to widen the road from two lanes to three. From the description they've given us so far, we, (along with some of our neighbors on both sides of Segwun) have had some thoughts and concerns. I'm sure they may share theirs, but I'd like to share ours in particular.

For reference, our address is 2525 Segwun, and we're located on the west side of the road, directly across from the intersection of Segwun and Alden Nash. And to try to keep it from being too lengthy, I'll assume you have reference to a map to see what we're describing.

I apologize in advance for it being wordy, but for you and all others who read this, if you can just be patient to track with me, it's really an important situation.

The situation around the intersection area is what we're most concerned about, so here are a few details about it. From just south of the intersection the road begins to descend downhill, with a curve to the left, with limited

sight distance (because of the curve and trees, brush, etc.) and a speed limit change, (which happens just a few feet north of our driveway, while on the slope). The speed limit change is from 55-45 northbound and 45-55 southbound. Also our driveway is located virtually directly across from the intersection.

As I describe some of our concerns (and ideas and possible solutions), I want to preface it by saying that what we want most going forward is to enhance the safety of this area for everyone involved. We know that the situation involves a number of different "players" - local residents on the main road, through-traffic, and that various types of vehicles are being operated through this area. Having said that, we know full well that the big picture of the area and the proposed project isn't just about us and our wants or needs. I also realize that there are statistics kept regarding crashes, etc., but as a local resident, we also witness a lot of things that are never reported and see a lot of hazards that aren't able to be tracked in conventional traffic data.

So here are the concerns we have:

1. Hill, Curve & Speed Limit-

- With the down-slope of the hill (northbound), the current speed limit changes from 55 mph to 45 mph with traffic already having significant down-hill momentum. Semi trucks consistently rely on compression braking with the grade of this hill.
- Add to it the intersection (Alden Nash & Segwun), the curve and an upcoming traffic light at the bottom of the hill (with another speed reduction to 35 mph just past that light) and you have a very challenging situation at best. It becomes hazardous with wet or contaminated pavement. We regularly see vehicles losing control and spinning out or ending up in the ditch, which often is not reported.

2. Driveway Entry / Exit (Affected by Speed Limit and Sight Distance)-

- Currently, we struggle with exiting our driveway due to the curve and the growth of trees and brush, creating a reduced ability to see approaching traffic from both northbound and southbound directions.
- We have a slight advantage of the existing shoulder being wide, but more often than not, we have a very difficult time exiting our driveway due to a combination of southbound traffic turning left onto Segwun (at the intersection) and southbound through traffic passing the left-turn traffic on the right (shoulder) while accelerating with the speed limit change from 45 mph to 55 mph. A side note here: the road markings / striping is consistently worn and non-standard, which creates confusion. But that also seems to encourage drivers to take the liberty of passing on the shoulder, often in a reckless fashion, jeopardizing our safety whenever we're at the end of the driveway trying to exit onto Segwun / Alden Nash.
- KCRC gave us a little history on why there is such a wide "shoulder" as it was originally intended as a "passing lane" for passing slow trucks climbing that hill. But they began to see the hazardous results of drivers trying to pass trucks and re-striped it, intending to not have a passing lane at all. Despite that, the unintended consequence of passing still occurs, particularly with drivers who are familiar with the area and drive it regularly.

3. Driveway Entry / Exit (Affected by the proposed Turn Lane)-

- In speaking with some of the folks at KCRC, they described how the addition of the turn lane would most likely take shape. They described the road being widened and a center turn lane being added from the intersection of Segwun & Alden Nash, northward to the intersection of Segwun and Grand River. They further described that the turn lane at the intersection of Alden Nash & Segwun would have a portion of it dedicated to a left turn onto south-bound Segwun Ave.
- Our concern here is that since our current driveway location is right across from the intersection, it would eliminate driveway access (both entry and exit) to and from the northbound direction of the main road. And it would severely restrict exit access from our driveway even to the southbound direction of the main road, particularly because of the even further limited sight distance of the curve (with the proposed southbound lane being located closer to the driveway) and traffic accelerating (45 to 55) right in front of our driveway.

- 4. Speed-increase (due to dedicated through lanes on either side of the center turn lane)-
- A few years ago, KCRC re-striped the lines on the main road, adding a "passing" lane on the right hand side of south-bound Segwun / Alden Nash, allowing for a place for traffic to turn left onto Segwun where it splits off from Alden Nash. Almost immediately, we noticed that traffic speed increased with the change in striping. Since the speed limit increases from 45-55 just before the Segwun / Alden Nash intersection, drivers would anticipate that increase and accelerate much earlier than before the striping change. This resulted in reduced sight-distance at our driveway exit and made it nearly impossible for us to even have a *chance* to turn out onto the main road, regardless of direction. (This reiterates what I mentioned in my second item above...)

And here are some of the solution ideas we have:

1. Speed Limit 45 mph:

- As I mentioned before one concern that we have is the hazard of the speed limit changing on the slope of the hill. I'd like to suggest the idea of keeping the speed limit at 45 mph (in both directions) between Grand River Dr and the top of the hill at Alden Nash (just south of the Alden Nash / Segwun Ave intersection), before it starts to slope down towards Lowell. The hope here would be to reduce the incidents and accidents that occur on the slope and give local residents more time to exit their driveways.

2. Road / Lane Striping:

- The idea here is to ensure that the striping is absolutely standard with no ambiguity in interpreting what constitutes a legal lane. As it is now, there is non-standard striping along the west edge of the southbound lane going uphill, which insinuates a passing lane. Coupled with the speed limit increase just before the Alden Nash / Segwun intersection, it's a recipe for disaster with both acceleration and evasion (of the left-turn Segwun traffic). Some drivers interpret the shoulder as a passing lane, and some don't. The ambiguity creates confusion and a hazardous situation for a driver having to make a decision about what to do next, especially when that driver is not a local or a regular who comes through here often and is really familiar.

3. Enforcement:

- Another component that we think needs to be a part of this project is enforcement. Without it, things may not be any less hazardous. However, a local Michigan State Police officer gave me some insight as to the fact that it's currently pretty hazardous to enact any enforcement in this stretch of road. That should tell us how important it is that a lot of consideration be given to how to improve the overall safety of this location as this project goes forward.
- He also gave some insight as to how speed limits are determined. Some of what he described bothered me a little and made it appear that we are now using the typical speeds that people drive to determine what speed limit should be posted. My concern here is that we're letting data drive too much of that and not enough common sense evaluation of the particular situation. If we carry the data-driven plan to its logical full conclusion, why should we even post speed limits if people are going to drive whatever they want? There certainly comes a point where common sense limits need to be imposed and enforced when people don't seem to be capable of making good judgment calls in that particular situation. This stretch of road is one of those cases!

In closing, I really want to reiterate how many of us local residents have strong concerns about the location and its current hazards, and the need to give serious consideration to the big picture of safety as this new project unfolds. It is indisputable that there are some problems and hazards here. This really needs to be taken seriously. We do our community a major disservice if we don't put forth some effort and energy to improve safety.

Laurel, thanks for the opportunity to pass these concerns and ideas along. I appreciate you being willing to forward these along to all the agencies involved in the road project. Both for you and anyone else who reads the comments, you all can feel free to reach out any time if you have questions or want to discuss things. I'll be happy to talk about it, and I would look forward to hearing other ideas, and getting a bigger picture of how all of this works in moving a project like this forward.

Regards,

Kirby P. Comeaux Jackson Aviation Services, LLC

GVMC FY2020-2023 TIP Approved September 26, 2019



HOME GVMC ➤ WM REGIONAL PROSPERITY ALLIANCE

TRANSPORTATION - MPO ~

REGIS ~

ENVIRONMENTAL PROGRAMS ~

FY2020-2023 TIP Development Update

MARCH 7, 2019

The Grand Valley Metropolitan Council (GVMC) is seeking comment on the project lists in the draft fiscal year 2020-2023 Transportation Improvement Program (TIP). The TIP document describes transportation projects for the next four years. Specific projects include road resurfacing, road reconstruction, bridge replacement, intersection improvements, intelligent transportation system upgrades, as well as non-motorized and transit-related projects.* The complete draft list of transportation projects is available at gymc.org/tip, along with a corresponding map.

A public meeting to discuss the draft project lists is scheduled for:

Monday, March 25

5:30 pm

Rapid Central Station

250 Grandville Ave SW

Grand Rapids, MI 49503

The meeting will be livestreamed on GVMC's Facebook page and results of GVMC's air quality and environmental justice analyses will also be available. MDOT will provide an opportunity to comment on the State Long Range Transportation Plan (SLRTP) at the meeting as well. To view the press release about this opportunity, please click here.

Individuals with disabilities requiring auxiliary aids for services and those in need of translation or interpreter assistance should contact GVMC to request accommodations for the meeting by March 20, 2019.

If you are unable to attend, please send your comments on the project lists to Laurel Joseph by email: laurel.joseph@gymc.org, phone: (616) 776-7610, or submit them online at gymc.org, phone: (616) 776-7610, or submit them online at gymc.org, phone: (616) 776-7610, or submit them online at gymc.org, phone: (616) 776-7610, or submit them online at gymc.org, phone: (616) 776-7610, or submit them online at gymc.org, phone: (616) 776-7610, or submit them online at gymc.org, phone: (616) 776-7610, or submit them online at gymc.org, phone: (616) 776-7610, or submit them online at gymc.org, phone: (616) 776-7610, or submit them online at gymc.org, phone: (616) 776-7610, or submit them online at gymc.org, phone: (616) 776-7610, or submit them online at gymc.org, phone: (616) 776-7610, or submit them online at gymc.org/tip by using the "submit to gymc.org/tip" at gymc.org/tip (616) 776-7610, or submit them online at gymc.org/tip (716) 76-7610, or submit them online at gymc.org/tip (716) 76-7610, or submit them online at gymc.org/tip (716) 76-7610, or submit them online at gymc.org/tip (716) 76-7610, or submit them online at gymc.org/tip (716) 76-7610, or submit them online at gymc.org/tip (716) 76-7610, or submit them online at gymc.org/tip (716) 76-7610, or submit them online at

GVMC is the Metropolitan Planning Organization for Kent and eastern Ottawa Counties.

Public notice of public participation activities and time established for public review of and comments on the TIP will satisfy the Program of Projects (POP) requirements for Section 5307 public involvement.

*The inclusion of a specific project does not guarantee construction







Andrea Faber

From: Grand Valley Metropolitan Council <andrea.faber@gvmc.org>

Sent: Monday, March 11, 2019 8:29 AM

To: Andrea Faber

Subject: We'd like your input on proposed transportation projects in Kent and eastern Ottawa

County

View this email in your browser



We'd Like Your Input!

The Grand Valley Metropolitan Council (GVMC) is seeking comment on the project lists in the draft fiscal year 2020-2023 Transportation Improvement Program (TIP). The TIP document describes transportation projects for the next four years. Specific projects include road resurfacing, road reconstruction, bridge replacement, intersection improvements, intelligent transportation system upgrades, as well as non-motorized and transit-related projects.* The complete draft list of transportation projects is available at gymc.org/tip, along with a corresponding map.

A public meeting to discuss the draft project lists is scheduled for:

Monday, March 25
5:30 pm
Rapid Central Station
250 Grandville Ave SW
Grand Rapids, MI 49503

The meeting will be livestreamed on GVMC's Facebook page and results of GVMC's air quality and environmental justice analyses will also be available.

MDOT will provide an opportunity to comment on the State Long Range

Transportation Plan (SLRTP) at the meeting as well.

Individuals with disabilities requiring auxiliary aids for services and those in need of translation or interpreter assistance should contact GVMC to request accommodations for the meeting by March 20, 2019.

If you are unable to attend, please send your comments on the project lists to Laurel Joseph by email: laurel.joseph@gvmc.org, phone: (616) 776-7610, or submit them online at gvmc.org/tip by using the "submit a comment" button by Wednesday, April 17, 2019. Comments can also be mailed to GVMC: 678 Front Ave NW • Suite 200 • Grand Rapids • MI • 49504.

GVMC is the Metropolitan Planning Organization for Kent and Eastern Ottawa Counties.

Public notice of public participation activities and time established for public review of and comments on the TIP will satisfy the Program of Projects (POP) requirements for Section 5307 public involvement.

*The inclusion of a specific project does not guarantee construction







Copyright © 2019 Grand Valley Metro Council, All rights reserved.

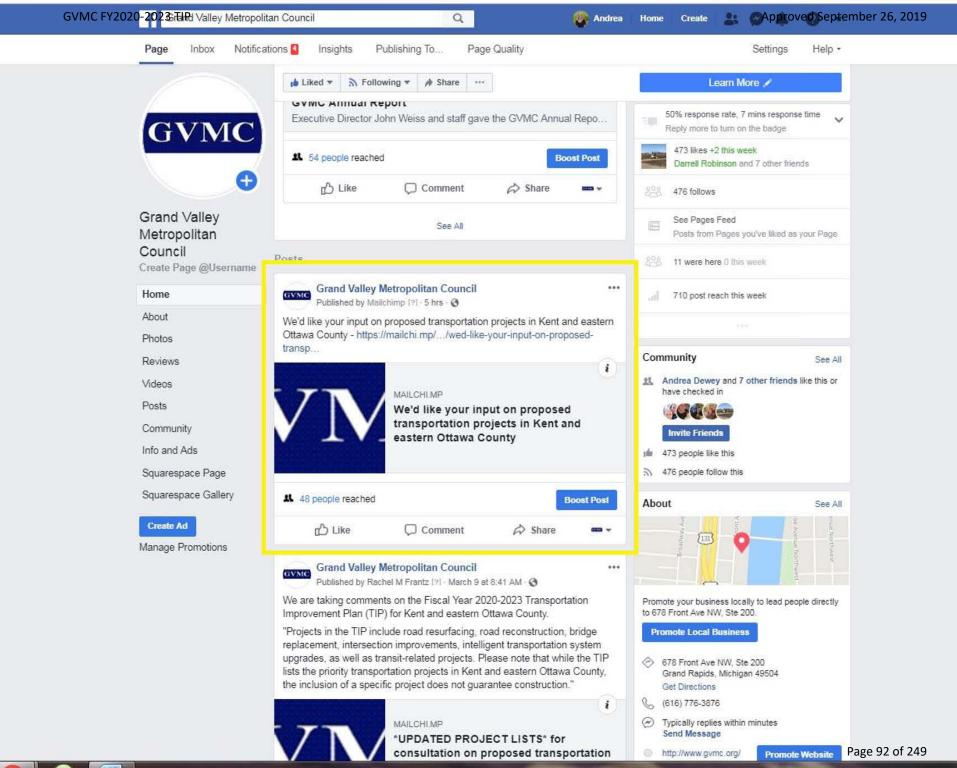
You are receiving this email because you opted in via our website or because you or someone at your organization expressed interest in receiving our updates.

Our mailing address is:

Grand Valley Metro Council 678 Front Ave NW Ste 200 Grand Rapids, MI 49504-5335

Add us to your address book

Want to change how you receive these emails?
You can <u>update your preferences</u> or <u>unsubscribe from this list</u>.









M



Trends for you Change

#VintageSixtySix

Introducing Vintage Sixty-Six from ALEX AND ANI.

Promoted by ALEX AND ANI

#NationalNappingDay

The Rapid is Tweeting about this

Amendola

9,502 Tweets

#MondayMotivation

173K Tweets

#FireTuckerCarlson

People rally to #FireTuckerCarlson over past remarks on women and child abuse

Trent Brown

14.6K Tweets

Zidane

Zinedine Zidane is confirmed as new Real Madrid manager

Tate

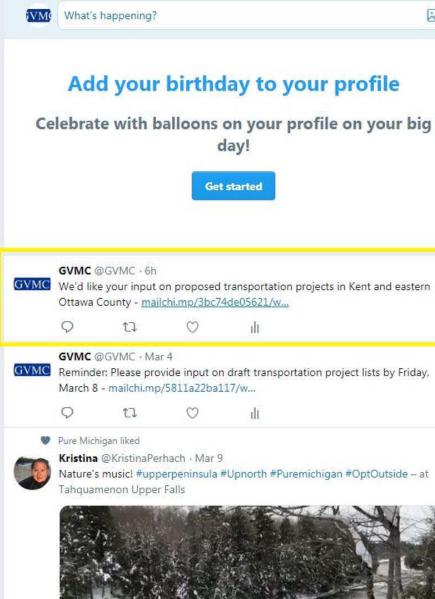
8 733 Tweets

Big Ten Tournament

3.674 Tweets

Tim Cook

36.5K Tweets









Advertise with Twitter





Community News & Events

MARCH 15 - MARCH 21, 2019

The Grand Rapids Times

PAGE 3

Obituary

Ms. Ellen Ann Robinson, 80, made her transition unexpectedly into the loving arms of her Heavenly Father on Monday, March 11, 2019, in Farmington Hills, Michigan. A Celebration of Life Memorial - Reception for Ms. Robinson will be held from 11:00 AM to 2 PM, Saturday, March 16, 2019 at the Fountain Funeral Home Chapel, 1765 Peck Street. Muskegon, Michigan. 49441.





CHANGE YOUR THOUGHTS CONTROL YOUR FEELINGS MODIFY YOUR BEHAVIOR

Gus Hopson Counseling Services LLC®

Gus Hopson MA, LLP, LPC Limited Licensed Psychologist Licensed Professional Counselor

616-299-0284

1057 Ardmore SE, Grand Rapids, MI 49507

Email: hopsy@sbcglobal.net Website: gushopsoncounseling.com

Events Calendar

To the Reader: Non - profit organizations, agencies and churches are invited to post events in the Event Calendar. Please submit the date, name of the event, time, location, name of the sponsor and contact information at least two (2) weeks in advance of the event. Send by e mail to staff@grtimes.com; fax to 616 - 245 - 1026 or by mail or drop off at the office address, 2016 Eastern Ave. SE, Grand Rapids, MI 49507 or submit on line at www.grtimes.com

The Grand Rapids Times reserves the option to decide whether to highlight an event with more details or an article.

Third Saturday of Each Month Alzheimer's Association Caregiver Support Group

St. Luke A.M.E. Zion Church, Pastor Dwight L. Gutridge

101 Delaware Street SE Grand Rapids, MI 49507 11:00 A..M.- 12:30 P. M. For more information/details Call 1-800-272-3900



Wednesday, March 20, 2019 Third Wednesday of each month (except December)

Job Fair (formerly Community Job Fair hosted by Kentwood Community Church) West Michigan Works West side Service

215 Straight Ave. NW Grand Rapids, MI 49504 9:00a.m. -12:00p.m

Sunday, March 17, 2019 Soul Food & Jazz Boston Soul Food Restaurant 1553 Kalamazoo Ave. SE Grand Rapids, MI 49501 12 Noon - 5:00p.m.

need counseling and can't afford it?

Individual & Family Counseling Sliding fee scale Participating with Medicare, Medicaid and most health care plans accepted

Bilingual services

Please call Family Outreach Center, Inc. (616) 247-3815 www.focgr.org



Compassion with no comparison.



The Choice is Crystal Clear For more than twenty-five years Crystal has served this community with compassion. For information, please call: 616.813.8351 or

(SLRTP) at the meeting. If you are unable to attend, please send your comments on the project lists to Laurel Joseph by email: laurel.joseph@gvmc.org, phone: (616) 776-7610, or

org/tip, along with a corresponding map.

Date: Monday, March 25

Place: Rapid Central Station 250 Grandville Ave SW Grand Rapids, MI 49503

Time: 5:30 pm

submit them online at gvmc.org/tip by using the "submit a comment" button by Wednesday, April 17. Comments can also be mailed to GVMC: 678 Front Ave NW · Suite 200 · Grand Rapids · MI · 49504.

The meeting will be livestreamed on GVMC's Facebook page as well. MDOT will also provide an opportunity to comment on the State Long Range Transportation Plan

WE'D LIKE YOUR INPUT

The Grand Valley Metropolitan Council (GVMC) is seeking comment on the project lists

include road resurfacing, road reconstruction, bridge replacement, intersection improvements, intelligent transportation system upgrades, as well as non-motorized and transit-

related projects.* The complete draft list of transportation projects is available at gvmc.

A public meeting to discuss the draft project lists is scheduled for:

in the draft fiscal year 2020-2023 Transportation Improvement Program (TIP). The TIP

document describes transportation projects for the next four years. Specific projects

Individuals with disabilities requiring auxiliary aids for services and those in need of translation or interpreter assistance should contact GVMC to request accommodations for the meeting by March 20, 2019.

GVMC is the Metropolitan Planning Organization for Kent and Eastern Ottawa Counties.

Public notice of public participation activities and time established for public review of and comments on the TIP will satisfy the Program of Projects (POP) requirements for Section 5307 public involvement.

*The inclusion of a specific project does not guarantee construction

DJ Dre Mixin the JAMS ALL NIGHT LONG! Complimentary Food Buffet • 50/50 Raffle Lincoln Country Club \$10 before 9:30pm

3485 Lake Michigan Dr.

Minutes From Downtown Grand Rapids | Time:8pm-1:00am


Presented by The Urban Ballroom For more info call Andre @ 616-821-2393

Like Us at Facebook



facebook.com/grtimes









El Vocero Hispano comunica el fallecimiento de la señora Paulina Suero, madre de nuestro compañero de trabajo y Editor de Deportes Wilson Vargas, en la ciudad de New Bedford, Massachusetts, el día miércoles 13 de marzo. El equipo de trabajo de nuestra compañía expresa sus condolencias a la familia y eleva una oración por el descanso eterno de su alma.

El Consejo Metropolitano de Grand Valley (GVMC) está buscando comentarios sobre las listas de proyectos en el borrador del año fiscal 2020-2023, Programa de Mejora del Transporte (TIP). El documento TIP describe los proyectos de transporte para los próximos cuatro años. Los proyectos específicos incluyen repavimentación de carreteras, reconstrucción de carreteras, reemplazo de puentes, mejoras de intersecciones, actualizaciones del sistema de transporte inteligente, así como proyectos motorizados y relacionados con el transito. * El borrador completo de la lista de proyectos de transporte está disponible en gymc.org/tip, junto con el mapa correspondiente.

La reunión pública para discutir el borrador de la lista de proyectos esta programada para:

Fecha: Lunes 25 de marzo

Hora: 5:30 pm

Lugar: Rapid Central Station

250 Grandville Ave SW Grand Rapids, MI 49503

La reunión también se transmitirá en vivo en la pagina de Facebook de GVMC. MDOT se brindará la oportunidad de comentar sobre el Plan Estatal de Transporte a Largo Plazo (SLRTP) en la reunión.

Si no puede asistir, envíe sus comentarios sobre las listas de proyectos a Laurel Joseph por correo electrónico: laurel.joseph@gvmc.org, teléfono: 616.776.7610, o envielos en línea a gymc.org/tip usando el botón "enviar el comentario" hasta el miércoles 17 de abril. Los comentarios también se pueden enviar por correo GVMC: 678 Front Ave NW *Suite 200 * Grand Rapids * MI * 49504.

Las personas con discapacidades que necesiten ayuda para los servicios y las personas que necesiten traducción o asistencia de interprete deben comunicarse con GVMC para solicitar adaptaciones para la reunión antes del 20 de marzo del 2019.

GVMC es la Organización de Planificación Metropolitana para los condados de Kent y Eastern Ottawa.

El aviso público de las actividades de participación pública y el tiempo establecido para la revisión y comentarios sobre el TIP cumplirán con los requisitos del Programa de Proyectos (POP) para la participación pública de la Sección 5307.

La inclusión de un proyecto específico no garantiza la construcción.



Gerardo Martino lanza convocatoria del 'Tri' para enfrentarse a Chile y Paraguay

Carlos Vela es el gran Jonathan Dos Santos. ausente en la lista de convocados que anunció el técnico argentino Gerardo Martino, en la que destaca el regreso de Luis Montes, para los partidos amistosos frente a Chile y Paraguay.

Un total de 12 jugaron considerados por el "Tata", en la que está Diego Lainez, mientras que de la Liga Mayor de Futbol (MLS) de Estados Unidos solo fue llamado

De la Liga MX destaca que Monterrey aportará a cinco jugadores; el cuadro de Guadalajara tiene a tres y América a dos elementos.

Sobresale que Luis Montes y Miguel Layún no estuvieron en el mini dores de Europa fue- ciclo que realizó el equipo mexicano hace algunas semanas en el Centro de Alto Rendimiento (CAR) de la Federación Mexicana de Futbol (FMF).

La concentración dará inicio el domingo en el Aeropuerto Internacional de la Ciudad de México y viajarán a San Diego por la tarde.

Los jugadores que están en Europa y en Estados Unidos se incorporarán en suelo californiano.

Tras el juego con Chile que se disputará el viernes, viajará hasta Santa Clara el domingo, donde el martes medirá fuerzas con el "cuadro "guaraní".



GVMC FY2020-2023 TIP Approved September 26, 2019



Andrea Faber

From: Andrea Faber

Sent: Tuesday, March 12, 2019 10:12 AM

Subject: Please post flyer at your location for GVMC's upcoming public meeting

Attachments: Flyer for public meeting.pdf

GVMC is asking all cities, libraries, townships, and jurisdictions within our MPO area to post the attached flyer at their locations in order to help advertise our upcoming public meeting. At this meeting, we will be reviewing the Transportation Improvement Program (TIP) development process and taking comment on the proposed transportation projects in Kent and eastern Ottawa County between FY2020-2023. Results of our recent environmental justice (EJ) and air quality analysis will also be available at the meeting, and MDOT will be presenting and taking comment on the State Long Range Transportation Plan (SLRTP) as well. For additional details, please see the attached flyer.

If you are unable to print this flyer, please let me know, and we will mail you a copy. If you need us to post this flyer at your location, please let me know, and we will post it at your office. If you have any other comments or questions, please feel free to contact me.

Thank you for your help in getting the word out about our upcoming public meeting.

Andrea Faber Transportation Planner Grand Valley Metro Council 678 Front Avenue NW Suite 200 Grand Rapids, MI 49504 (ph): 616.776.7603

(fax): 616.774.9292

We'd Like Your Input

What is the TIP?

The TIP document describes transportation projects for the next four years. Specific projects include road resurfacing, road reconstruction, bridge replacement, intersection improvements, intelligent transportation system upgrades, as well as transit-related and non-motorized projects. However, the inclusion of a specific project does not guarantee construction.



About GVMC:

GVMC is the
Metropolitan
Planning
Organization for Kent
and Eastern Ottawa
Counties.

www.gvmc.org

The Grand Valley Metropolitan Council (GVMC) is seeking comment on the project lists in the draft fiscal year 2020-2023 Transportation Improvement Program (TIP).

The draft TIP project lists and a corresponding map are available at gvmc.org/tip or at GVMC's office. A public meeting to discuss the draft project lists is scheduled for:



Date: Monday, March 25

Time: 5:30 pm

Place: Rapid Central Station

250 Grandville Ave SW Grand Rapids, MI 49503

If you are unable to attend, written comments will be accepted through Wednesday, April 17, 2019. Please send comments to Laurel Joseph by mail (678 Front Ave NW, Suite 200, Grand Rapids, MI 49504), email (laurel.joseph@gvmc.org), call (616) 776-7610, or submit comments online at gvmc.org/tip using the "submit a comment" button.

Individuals with disabilities requiring auxiliary aids for services and those in need of translation or interpreter assistance should contact GVMC to request accommodations for the meeting by March 20, 2019.

Public notice of public participation activities and time established for public review of and comments on the TIP will satisfy the Program of Projects (POP) requirements for Section 5307 public involvement.

Press Release Public Meeting

Campaign Preview

HTML Source

Plain-Text Email

Details

View this email in your browser



The Grand Valley Metropolitan Council (GVMC) is seeking comment on the projects in the draft fiscal year 2020-2023 Transportation Improvement Program (TIP) proposed by local jurisdictions, transit agencies, and state and federal transportation officials in accordance with the joint regulations of the Federal Highway Administration (FHWA) and the Federal Transit Administration (FTA). These projects include resurfacing and reconstruction, bridge replacement, intersection improvements, intelligent transportation system upgrades, as well as non-motorized and transit projects, totaling approximately \$230 million in local, state, and federal funding.

For additional information, including details about our upcoming public meeting, please

GVMC FY2020-2023 TIP

view our press release.







Copyright © 2019 Grand Valley Metro Council, All rights reserved. You are receiving this email because you are currently included on GVMC's media list.

Our mailing address is:

Grand Valley Metro Council 678 Front Ave NW Ste 200 Grand Rapids, MI 49504-5335

Add us to your address book

Want to change how you receive these emails? You can <u>update your preferences</u> or <u>unsubscribe from this list</u>.



ADA TOWNSHIP • ALGOMA TOWNSHIP • ALLENDALE TOWNSHIP • ALPINE TOWNSHIP • BELDING • BYRON TOWNSHIP • CALEDONIA • CALEDONIA TOWNSHIP • CANNON TOWNSHIP • CASCADE TOWNSHIP

CEDAR SPRINGS • COOPERSVILLE • COURTLAND TOWNSHIP • EAST GRAND RAPIDS • GAINES TOWNSHIP • GEORGETOWN TOWNSHIP • GRAND RAPIDS • GRAND RAPIDS TOWNSHIP • GRANDVILLE

GREENVILLE • HASTINGS • HUDSONVILLE • IONIA • JAMESTOWN TOWNSHIP • KENT COUNTY • KENTWOOD • LOWELL • LOWELL TOWNSHIP • MIDDLEVILLE • NELSON TOWNSHIP

OTTAWA COUNTY • PLAINFIELD TOWNSHIP • ROCKFORD • SAND LAKE • SPARTA • TALLMADGE TOWNSHIP • WALKER • WAYLAND • WYOMING

FOR IMMEDIATE RELEASE

Monday, March 11, 2019

Contact: Andrea Faber, Transportation Planner

Phone: 616-776-7603

E-mail: andrea.faber@gvmc.org

Grand Valley Metro Council Seeks Input on Projects in Draft FY2020-2023 Transportation Improvement Program (TIP)

Grand Rapids, MI – The Grand Valley Metropolitan Council (GVMC) is seeking comment on the projects in the draft fiscal year 2020-2023 Transportation Improvement Program (TIP) proposed by local jurisdictions, transit agencies, and state and federal transportation officials in accordance with the joint regulations of the Federal Highway Administration (FHWA) and the Federal Transit Administration (FTA). These projects include resurfacing and reconstruction, bridge replacement, intersection improvements, intelligent transportation system upgrades, as well as non-motorized and transit projects, totaling approximately \$230 million in local, state, and federal funding. The draft lists of transportation projects are available at gymc.org/tip, along with a corresponding map.*

A public meeting to discuss the proposed projects is scheduled for:

Date: Monday, March 25

Time: 5:30 pm

Place: Rapid Central Station

250 Grandville Ave SW Grand Rapids, MI 49503

The meeting will be livestreamed on GVMC's Facebook page and results of GVMC's air quality and environmental justice analyses will also be available. MDOT will provide an opportunity to comment on the State Long Range Transportation Plan (SLRTP) at the meeting as well.

Individuals with disabilities requiring auxiliary aids for services and those in need of translation or interpreter assistance should contact GVMC to request accommodations for the meeting by March 20, 2019.

Comments on the project list should be directed to Laurel Joseph and can be submitted by email: laurel.joseph@gvmc.org, phone: (616) 776-7610, or online at gvmc.org/tip by using the "submit a comment" button. Comments can also be mailed to GVMC: 678 Front Ave NW • Suite 200 • Grand Rapids • MI • 49504. Comments must be received by Wednesday, April 17, 2019 for consideration.

*The inclusion of a specific project does not guarantee construction

Public notice of public participation activities and time established for public review of and comments on the TIP will satisfy the Program of Projects (POP) requirements for Section 5307 public involvement.

If you would like additional information about the TIP development process, please call Laurel Joseph at (616) 776-7610 or email laurel.joseph@gvmc.org.

###

The Grand Valley Metro Council (GVMC) is a council of governments dedicated to enhancing the quality of life of the people of our metropolitan area through collaboration among regional partners. For more information on GVMC, please visit gymc.org.

GVMC FY2020-2023 TIP Approved September 26, 2019



Andrea Faber

From: Grand Valley Metropolitan Council <andrea.faber@gvmc.org>

Sent: Monday, November 26, 2018 3:20 PM

To: Andrea Faber

Subject: GVMC Begins Development of FY2020-2023 Transportation Improvement Program



Grand Valley Metropolitan Council Begins TIP Development Process

The Grand Valley Metropolitan Council is pleased to announce that it is beginning the process of developing the FY2020-2023 Transportation Improvement Program (TIP). The TIP identifies transportation projects proposed by local jurisdictions, transit agencies, and state and federal transportation officials in accordance with the joint regulations of the Federal Highway Administration (FHWA) and the Federal Transit Administration (FTA). It is a federally required document that is updated every three years.

The Transportation Programming Study Group, a subcommittee of GVMC's Technical Committee, will be meeting on Monday, December 3, and Wednesday, December 5, at 9:00 am at GVMC's office to select projects for the TIP. Safety, condition, and congestion deficient transportation facilities that will be considered for improvement during the TIP development process are listed on GVMC's website. All federal monies returned to the Grand Rapids metro area from the federal fuel tax are distributed through this process.

There will be numerous opportunities for the public to participate in the development of the TIP over the next several months, including submitting comments about proposed projects

If you would like additional information about the TIP development process, please email <u>Laurel Joseph</u> or call (616) 776-7610.

Individuals with disabilities requiring auxiliary aids for services and persons requesting translation or interpretation assistance should email Andrea Faber or call (616) 776-7603.









Copyright © 2018 Grand Valley Metro Council, All rights reserved.

You are receiving this email because you or someone at your organization expressed interest in staying informed about opportunities to become involved in the process for selecting transportation projects and priorities for Kent and eastern Ottawa County.

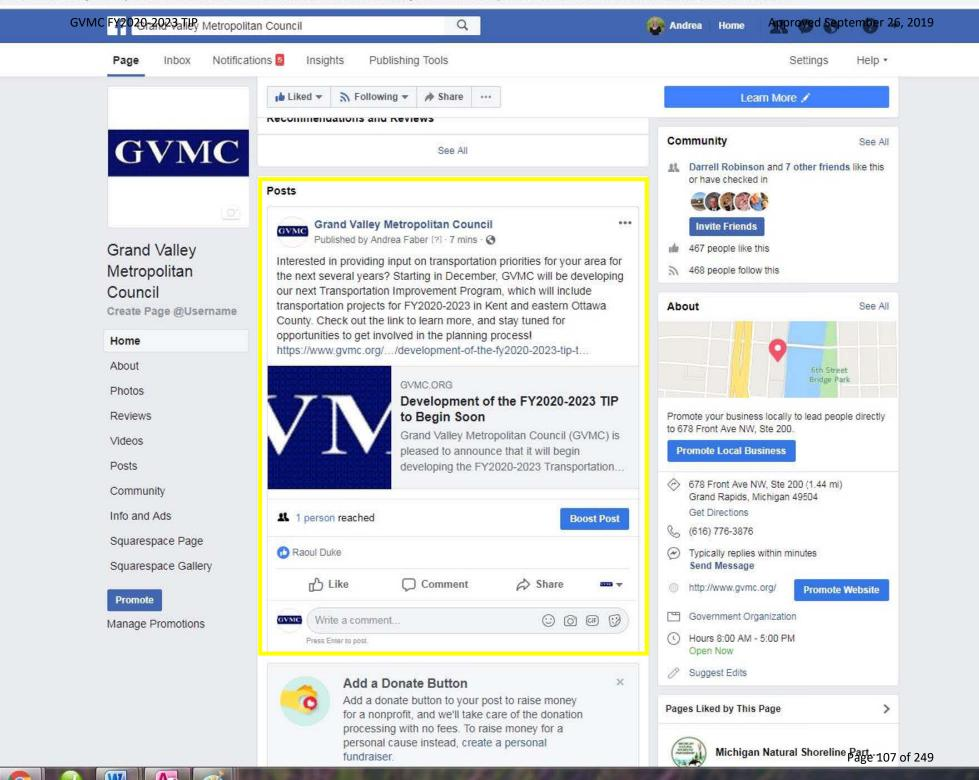
Our mailing address is:

Grand Valley Metro Council 678 Front Ave NW Ste 200 Grand Rapids, MI 49504-5335

Add us to your address book

Want to change how you receive these emails?





Ch









Search Twitter



Mr. Cooper @ @MrCooper X

Followed by GrandRapids Magazine

Followed by GrandRapids Magazine

AMC Wyoming @AMCWy... ×

Peter Varga @PeterVarga_ ×

Who to follow . Refresh . View all

Follow

Follow

Follow

© 2018 Twitter About Help Center Terms

Status Apps Jobs Marketing Businesses

Privacy policy Cookies Ads info Brand Blog

S Find people you know

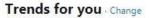
Advertise with Twitter

Developers

Promoted

and others





#HomecomingTV **

#HomecomingTV has the critics buzzing! Watch now on @PrimeVideo.

Promoted by Homecoming

#ThanksgivingEve

20.7K Tweets

#WednesdayWisdom

81.7K Tweets

#thanksgivingtravel

4,321 Tweets

#ThanksGIFing

#WellnessWednesday

1,319 Tweets

Jack Nicklaus

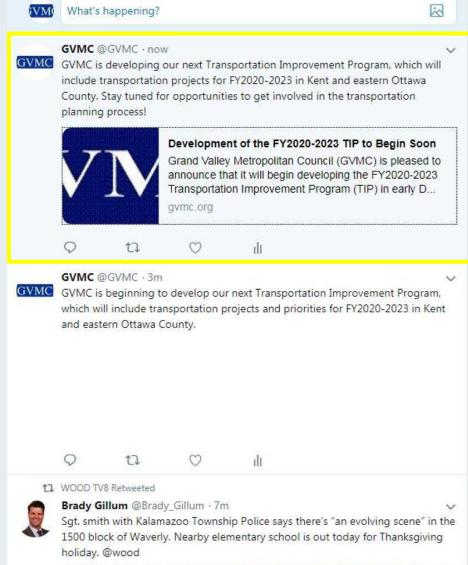
#HowIMakeADifference

5.199 Tweets

AmazonSmile

1,676 Tweets

#RomaineLettuceOutbreak

















Andrea Faber

From: Andrea Faber

Sent: Monday, November 26, 2018 3:02 PM

To: Andrea Faber

Subject: GVMC Begins FY2020-2023 Transportation Improvement Program (TIP) Development

Process

Attachments: Press Release FY2020-2023 TIP.pdf

GVMC is pleased to announce that it is beginning the development process of the FY2020-2023 Transportation Improvement Program (TIP). Please see the attached press release for additional information, and please contact me with questions.

Andrea Faber Transportation Planner Grand Valley Metro Council 678 Front Avenue NW Suite 200 Grand Rapids, MI 49504 (ph): 616.776.7603

(fax): 616.774.9292



ADA TOWNSHIP • ALGOMA TOWNSHIP • ALLENDALE TOWNSHIP • ALPINE TOWNSHIP • BELDING • BYRON TOWNSHIP • CALEDONIA TOWNSHIP • CANNON TOWNSHIP • CASCADE TOWNSHIP • CEDAR SPRINGS COOPERSVILLE • COURTLAND TOWNSHIP • EAST GRAND RAPIDS • GAINES TOWNSHIP • GRAND RAPIDS TOWNSHIP • GRAND RAPIDS TOWNSHIP • GREENVILLE • HASTINGS HUDSONVILLE • IONIA • JAMESTOWN TOWNSHIP • KENT COUNTY • RETWOOD • LOWELL • LOWELL TOWNSHIP • MIDDLEVILLE • OTTAWA COUNTY • PLAINFIELD TOWNSHIP • ROCKFORD

SAND LAKE • TALLMADGE TOWNSHIP • WAYLAND • WYOMING

FOR IMMEDIATE RELEASE

November 26, 2018

Contact: Andrea Faber, Transportation Planner

Phone: 616-776-7603

E-mail: andrea.faber@gvmc.org

Grand Valley Metro Council Begins Development of FY2020-2023
Transportation Improvement Program

Grand Rapids, MI - The Grand Valley Metropolitan Council is pleased to announce that it is beginning the process of developing the FY2020-2023 Transportation Improvement Program (TIP). The TIP identifies transportation projects proposed by local jurisdictions, transit agencies, and state and federal transportation officials in accordance with the joint regulations of the Federal Highway Administration (FHWA) and the Federal Transit Administration (FTA). It is a federally required document that is updated every three years.

The Transportation Programming Study Group, a subcommittee of GVMC's Technical Committee, will be meeting on Monday, December 3, and Wednesday, December 5, at 9:00 am at GVMC's office to select projects for the TIP. Safety, condition, and congestion deficient transportation facilities that will be considered for improvement during the TIP development process are listed on GVMC's website. All federal monies returned to the Grand Rapids metro area from the federal fuel tax are distributed through this process.

There will be numerous opportunities for the public to participate in the development of the TIP over the next several months, including submitting comments about proposed projects or transportation priorities and attending public meetings.

All opportunities for public involvement will be listed on gvmc.org and on GVMC's Facebook page.

The Grand Valley Metro Council (GVMC) is a council of governments dedicated to enhancing the quality of life of the people of our metropolitan area through collaboration among regional partners. For more information on GVMC, please visit gymc.org.

###

If you would like additional information about the TIP development process, please call Laurel Joseph at (616) 776-7610 or email laurel.joseph@gvmc.org.

Cookie business offers recipe for success GVMC

cial enterprise rtners with Dégagé inistries to offer b opportunities for omen in crisis.

chel Watson nd Rapids Business Journal


wn through the doors of gagé Ministries by 50 mph ids and snow last winter, Su-Schnur was "frozen stiff" needed a place to stay that s off the streets. Little did she ow that within five months, she uld also have a job as a baker d a newfound family.

Just over a year after coming to gagé Ministries, Schnur works time at Pauls' Moms' Cookies MC), a social enterprise bakfounded by Cindy Knape and ris Mason, who both have sons med Paul.

PMC - which makes cookies the kitchens of Dégagé, 144 S. vision Ave., and Trinity United thodist Church, 1100 Lake – is a fór-profit busiss that funnels all of its proeds into Dégagé's Open Door omen's Center, an overnight elter for women in crisis that so helps residents set and meet als for getting back into permant housing.

Knape and Mason founded IC seven years ago. In the be-ming, proceeds went to The anasseh Project, an anti-sex afficking ministry of Wedgwood ristian Services, then later to a ls school in Sudan. In 2015, the unders formed the now-excluve partnership with Dégagé.

PMC sells the cookies one at degagecookies myshopify.



VOLUNTEERS LINDA BELGIANO, foreground, and Meri Leidel make cookies on baking day for the social enterprise Pauls' Moms' Cookies. Courtesy Dégagé Ministries

com, as well as at Meijer's Bridge Street Market, Forest Hills Foods and Kingma's Markets in Ada and Plainfield Township.

Cookie varieties currently available include Lemon Cherry Dream, Mint Meltaways, Molasses Ginger, Peanut Butter Chocolate Ganache (gluten-free), Salted Caramel Chocolate Chunk and Oatmeal Berry. Knape developed the recipes, which she said took "at least". 20 iterations to get just

Income from the business has more than doubled since PMC teamed up with Degage three years ago. The nonprofit last year appointed Zenobia Taylor-Weiss as the cookie business coordinator to assist the founders. So far, PMC has hired five graduates of the Open Door program and has amassed 20 to 30 volunteers from area churches and the commu-

Schnur is far from the only former resident whose life has been touched by PMC, but she is one of the most outspoken.

I was approached on the first day when I came here last year by Chris (Mason)," she said. "She approached me because she had

found out I had been working at an assisted (living) facility as a cook, so she thought I would be good at Pauls' Moms' Cookies. It was my first day coming in from 50-mile-an-hour winds and the bad snowstorm where I was staying on the river. So I was frozen stiff, and I was listening to her preach to me that 'You've got to do this.' I said, 'Well, I'll think about it after I find out what the program is here first, because I had just arrived. Everything was so new, and she was already offer-

CONTINUED ON PAGE 7 >>

Grand Rapids weighs brownfield amendment

roposed plan would low investment of 208K into 16 taxpreclosed properties.

ıren Wynder and Rapids Business Journal

ne city of Grand Rapids is mullg over a proposed brownfield nendment, allowing for the delopment of affordable housing 1 16 tax-foreclosed properties in

According to an item on the rand Rapids City Commission enda dated Nov. 27, the Kent ounty Treasurer foreclosed on 2 properties for nonpayment of xes in. The city then acquired l of the tax-foreclosed properties om the county for \$136,580 via e property management fund.

The city then conveyed them the Kent County Land Bank uthority - which does business InnovaLaB — under a property ansfer and service provision

Kara Wood, executive director f the Grand Rapids Brownfield Redevelopment Authority, said InnovaLaB will provide certain services for the property, including quieting titles, and is responsible for all aspects of ownership of the

The city will re-acquire the properties on completion of all services required under the property transfer agreement and after the city commission considers approval of the brownfield amend-

Of the 22 properties, 16 have homes and are brownfield eligible. The Brownfield Plan Amendment would allow the BRA to invest approximately \$13,000 into each property, or \$208,000 altogether. Brownfield funding would be used mainly for assisting with lead hazard remediation and/or demolition of existing structures on the

According to city documents, the city commission will consider approving funding on Dec. 4, and the city will re-acquire the properties from InnovaLaB later in the

The Grand Rapids Community Development and Economic Development departments have collaborated on an application that nonprofit housing developers may submit to acquire the tax-foreclosed properties from the city and to apply for various funding sources, including HOME Investment Partnership funds. City staff will work to develop projects at the individual properties with nonprofit housing development partners.

The Community Development Department also will work to distribute approximately \$370,000 to qualifying projects proposed by developers.

In a memo to the city commission, Wood said while the BRA has sufficient revenues to finance the projects as proposed, this should be viewed as a pilot project, and additional revenues likely will be necessary to sustain a similar program in future years.

According to the terms of each BRA loan, obligation to repay would come only from any tax increment revenues generated by the property between 2020 and 2030. The BRA would subsequently capture tax increment revenues between 2031 and 2035.

The BRA estimates a total taxincrement capture of \$225,740 over a 15-year period.

All 16 tax-foreclosed properties

are located within the Grand Rapids metro area. The properties to be considered for the Brownfield Plan Amendment are:

•1128 Cora St. NW

•843 Bristol Ave. NW

•757 Olympia St. SW

524 Bekius Ct. SW

•1000 Union St. SE •1255 Ionia Ave. SW

2031 Eastern Ave. NE

•1264 Jefferson Ave. SE 219 Montgomery St. SE

•1731 Madison Ave. SE

•937 Grandville Ave. SW •808 Sixth St. NW

•815 Union St. SE

•817 College Ave. SE

•719 Prospect Ave. SE •1900 Palace Ave. SW

Wood also argued the proposal could help to achieve the city's goals on affordable housing by

partnering with InnovaLaB and local nonprofits.

The project was presented to the Economic Development Project Development Team on Nov. 13 with an update on progress in developing individual projects. The Brownfield Redevelopment Authority approved and recommended the Brownfield Plan Amendment on Oct. 17.

to identify funding needs

Number of road miles in Kent, Ottawa rated 'good' has declined from 481 in 2016 to 297 in 2018.

Ehren Wynder Grand Rapids Business Journal

The Grand Valley Metro Council has begun the planning process for the fiscal year 2020-23 Transportation Improvement Program.

The TIP identifies transportation projects within Kent and eastern Ottawa counties proposed by local jurisdictions, transit agencies, and state and federal transportation officials. Federal law requires the TIP to be updated every three years.

The Transportation Programming Study Group, a subcommittee of GVMC's Technical Committee, will have two public meetings at 9 a.m. Dec. 3 and Dec. 5 at GVMC's office, 678 Front Ave. NW, Suite 200, Grand Rapids, to select eligible projects for the TIP. The meetings also will have op-portunities for public comment.

"It's a lack of funding and it illustrates the need to develop asset management plans with the hope of improving the condition of our network into the future."

Andrea Faber

Over 1,700 road projects in Kent and eastern Ottawa counties will be considered for TIP eligibil-

The initial planning process for the FY2020-23 TIP comes at a critical time for the state of local roads. Andrea Faber, transportation planner for GVMC, said the pavement condition of roads in the GVMC's jurisdiction has gradually been declining over the past three years.

"It's a lack of funding, and it illustrates the need to develop asset management plans with the hope of improving the condition of our network into the future," she said.

According to data from GVMC's transportation department, the number of road miles rated good and fair in Kent and eastern Ottawa counties has declined from 481 good in 2016 to 297 in 2018. The number of road miles rated fair has gone up slightly, 489 in 2016 to 490 in 2018.

In addition, the number of road miles rated poor has risen, from

CONTINUED ON PAGE 13 →

RAND RAPIDS BUSINESS JOURNAL (ISSN 45-4055) is published weekly, with an dra issue in December, by Gemini Media; 49 Ottawa Ave. NW, Grand Rapids, MI 9503-1444. Telephone (616) 459-4545; xx 459-4800. General e-mail: bjinfo@grbj. om. Periodical postage paid at Grand Rapids,

POSTMASTER: Send address changes to RAND RAPIDS BUSINESS JOURNAL, 549 ttawa Ave. NW, Suite 201, Grand Rapids, MI 49503-1444. Copyright ©2018 by Gemini Media. All rights re-served. Grand Rapids Business Journal is mailed

weekly to executives, managers and professionals throughout Metro Grand Rapids and West Michigan. The subscription rates in continental U.S. are: \$59 per year; \$79 - 2 years; \$99 * 3 years. Rates for Canada and U.S. possessions are \$84 per year. Subscription rates include the annual Book of Lists and additional special publications. Please inquire for overseas rates. Subscriptions are not retroactive; single issue and newsstand \$2, by mail \$3; back issues \$4 when available, by mail \$5. Advertising rates and specifications at www.grbj.com or by request. Grand Rapids Business Journal does not accept unsolicited contributions.

General Editorial Inquiries: editorial@grbj.com General Sales Inquiries: advertisingsales@grbj.com Website: www.grbj.com

Find us on Facebook facebook.com/grbusinessjournal

Ewitter twitter.com/grbj

DECEMBER 3, 2018 GRAND RAPIDS BUSINESS JOURNAL 13

GAGES I mortgages filed with Kent County

r of Deeds \ Kurt et al, Macatawa Bank, Condo-pass Trail, \$308,000

LINK, John R. et al, Independent Bank, er Bros Add No. 1, Lot 102, \$213,400 ETE HEALTH HOLDINGS LLC, Live Banking Co., Steinmann's Assessor's No. 32, Lot 838, \$325,000

NE HOMES LLC, United Bank of igan, Condo-Vistas at Rivertown Park, 227

O, Sonja et al, Lake Michigan Credit n, Wise & Carrier's Alger Park Add, 8, \$269,800 William D. et al, PHH Mortgage

., Alpine Twp., \$232,000 TUR-VENKATARAM, Suhas et al,

Michigan Credit Union, Condo-Grand Townhomes, \$205,640 Independent Bank, Condo-Belmont

s Condominiums, \$850,000 Ryan C. et al. Northpointe Bank, ne Twp., 33-10-12, \$234,650

Christopher A. et al, JPMorgan Chase, Solon Twp., 13-10-11, \$205,675 SER, Charles C. et al, Lake Michigan It Union, Bella Vista Shores No. 16, Lot \$284,999

EN, Nicholas Marvin et al, Churchill gage Corp., Solon Twp., 29-10-11, 405

WASH SYSTEMS INC., Old National , Plainfield Twp., 33-8-11, \$387,840 Nathan et al, Polaris Home Funding Cascade Woods No. 5, Lot 112,

Kevin et al, Fifth Third Mortgage Co., ade Twp., 3-6-10, \$204,040

Jason A. et al, Mercantile Bank lichigan, Condo-Tiger Lily Estates, AA & WURN BUILDERS INC. Lake

igan Credit Union, Heritage Park of ford No. 4, Lot 158, \$245,250

William J. et al, Huntington National Condo-The Rowe, \$400,000 SCHOOL INVESTORS LLC, Oetman vating, Avery's Plat of Lowell, Lot 1, ,000

i, Ha et al, Lake Michigan Credit n, Condo-Rolling Meadows, \$232,500 IMER, James et al, Lake Michigan it Union, Johnson Estates No. 2, Lot

, Thu-hîen et al, Quicken Loans, wood, 12-6-11, \$256,000

Frank H. et al, One Reverse Mortgage, ma Twp., 25-9-11, \$375,000 CONSTRUCTION INC., Chemical Jasonville Ridge, Lot 9, \$400,000 Christopher M. et al, Lake_Michigan it Union, Meyering Lake Drive Est. Lot 247, \$720,000

K, Rachelle et al, United Bank of ligan, Bowne Twp., 5-5-9, \$213,750 LEZ, Bobbi J. et al, Lake Michigan it Union, Chase Farms, Lot 2, \$227,500 INE, Todd et al, Quicken Loans, Bowne 34-5-9, \$236,000

Nelson J., et al, Lake Michigan it Union, Condo-Hidden Ridge lominiums, \$255,000

ELL, Matthew S. et al, Lake Michigan it Union, Lowell Twp., 15-6-9, \$216,481 RT, Jonathan et al, Independent Bank, town Valley III, Lot 126, \$311,030

A, Kenneth et al, West Michigan munity Bank, Rockford, \$375,000 James et al, United Bank of Michigan, ne Twp., 18-5-9, \$480,500 ELL, Marc et al, Lake Michigan Credit

Condo-Sienna Pointe, \$201,600 WICZ, David A. Timmons et al, Lake igan Credit Union, Condo-Arthur's m Condominium, \$453,100

LAR, Spencer S. et al, Mercantile of Michigan, Condo-Russell Ridge, ',000

Z, Ronald A. et al, Bank of America, 5 Sub, Lot 4, \$540,000 HOLDINGS LLC, Schirmer, Grand

is, 29-7-11, \$350,000 homas et al, Chemical Bank, Ottawa

nomas et al, Chemical Bank, Ottawa Lot 86, \$300,000 DPERTIES-WEST MAIN STREET LLC, nical Bank, Richard's & Wickham's Lot 1, \$500,000 Y ENTERPRISES LLC, Chemical Bank,

ISMA, Keith et al, Huntington National , Cascade Twp., 11-6-10, \$250,000 RD, Steven et al, Loandepot.com, erry Farms IV, Lot 159, \$229,955

RLENDE, Trent et al, Old National , Estelle's Add, Lot 154, \$232,750 , Danielle et al, Churchill Mortgage Planters Ridge, Lot 8, \$387,600

IK, Todd A. et al, Lake Michigan Credit n, Homes Of Summerwind, Lot 18, ,200

EAL ESTATE LLC, Mercantile Bank of igan, Walker, 8-7-12, \$720,000 Nina et al, Commercial Bank, Oakfield

14-9-9, \$236,640 , Kraig et al, Gold Star Mortgage icial Group, Rockford Highlands No. 2, 4, \$284,050

Z, Stephanie Marie et al, Mercantile

of Michigan, Condo-Serenity Ridge, 1,000 , Michael P. et al, Ark-La-Tex Financial ces, Condo-Dix Farm, \$439,920

KIEWICZ, Jennifer et al, AmeriFirst icial Corp., Rockford Highlands No. 2, 4, \$212,720

R, Justin J. et al, Lake Michigan Credit n, Railside West, Lot 35, \$352,500 Benjamin L et al, Lake Michigan it Union, Masonic Home 2nd Add, Lot 246,750

Margarita D. et al, Lake Michigan it Union, Condo-Center Park South,

MOULTON, Daniel Russell-Lee et al, Quicken Loans Inc., Condo-The Heathers, \$213,750 HILLIS, Jonathan et al, Lake Michigan Credit Union, Moonlight No. 1, Lot 3, \$216,000

LAWRENCE, Joseph S. et al, Lake Michigan Credit Union, Glen Valley Estates, Lot 57, \$276,844

ROERSMA & WURN BUILDERS INC., Lake Michigan Credit Union, Summit Crest, Lot 2, \$279,855

PFLUG, Mark I. & Patricia H. Trust et al, Dart Bank, South Ada Village, Lot 2, \$453,100 SINGH, Kamaljit et al, Huntington National Bank, Condo-Stonegate of Byron Center, \$292,350

SABIHIRA, Bahati et al, Adventure Credit Union, Hanna Lake Trails, Lot 37, \$303,900 VITALE, Salvatore et al, Lake Michigan Credit Union, Steinmann's Assessor's Plat No. 24, Lot 595, \$204,000

TITTLE, Ashley et al, Fifth Third Mortgage Co., Princeton Estates No. 2, Lot 172, \$213,600 TROWBRIDGE LLC, Mercantile Bank of Michigan, Steinmann's Assessor's Plat No. 28, Lot 714, \$722,020

BORTHS, Ryan E. et al, Lake Michigan Credit Union, Condo-Stoneshire Condominiums, \$348,000

ZEINSTRA, Steven et al, Nationstar Mortgage, Van Singel Farms No. 2, Lot 41, \$260,000 OLIVER-BEHEE, Karen et al, PNC Bank, Condo-West Village Development Site Condo, \$464,000

WYMAN, Cheri Lynn et al, Ditech Financial, Cannon Twp., 14-8-10, \$377,852 COLLINGS, Jay M. et al, Lake Michigan Credit

Union, Condo-Squire Estates, \$304,000 DYKENS, Nathaniel et al, Lake Michigan Credit Union, Royal Oak Estates Sub, Lot 48, \$215,910

NAGULAPALLY, Abhinav Beeravally et al, Lake Michigan Credit Union, Condo-Ledgestone, \$203,220

STEGEHUIS, James E. et al, Macatawa Bank,

Gaines Two., 15-5-11, \$359,862

ROZENDAAL, Lawrence A. et al, Macatawa Bank, Walker, 29-7-12, \$360,000 FROST, Jeremy et al, Macatawa Bank, Cascade Twp., 12-6-10, \$450,000

FREUND, Kurt M. et al, Macatawa Bank, Condo-River House at Bridgewater Place,

\$332,000 GUNDARAPU, Srilatha et al, Quicken Loans, Condo-Carlisle Crossings Site Condominiums, \$393,075

RASCH, Donald G. et al, ChoiceOne Bank, Tyrone Twp., 21-10-12, \$326,500

HANNA, Matthew et al, Private Mortgage Wholesale, Union Blvd. Add, Lot B,

CAMPBELL, Shannon et al, Guaranteed Rate, Cannon Twp., 1-8-10, \$288,461

WALKER RIDGE LAND HOLDINGS LLC, Chemical Bank, Walker, 3-7-12, \$240,000 GASKEY, Teresa Daniels et al, TCF National Bank, Condo-Egypt Creek Estates, \$350,000.

ROERSMA & WURN BUILDERS INC., Lake Michigan Credit Union, Heritage Park of Rockford No. 4, Lot 158, \$245,250

TUTHILL, Michael et al, AmeriFirst Financial Corp., Creek View Estates, Lot 11, \$210,900 TREETOPS COLLECTIVE, West Michigan Christian Foundation, Gilbert's Sub, Lot 1, \$500,000

WILLIAMSON, Timothy S. et al, PNC Bank, McKee's Add, Lot 10, \$220,190

HARIG, Jacob et al, Lake Michigan Credit Union, Condo-Troy Farms Site Condominiums, \$299,250

WARREN, Joshua et al, Lake Michigan Credit Union, Condo-Clements Mill, \$275,000 JOHNSON, Derek et al. Finance of America Mortgage, \$344,000 Condo-Hunter's

DAWSON, Gilbert P. et al, Lake Michigan Credit Union, Condo-68 West, \$275,000 JOHNSON, Gretchen E. et al, Waterstone Mortgage Corp., Rivertown No. 3, Lot 97,

CF DEVELOPMENT LLC, Mercantile Bank of Michigan, Byron Twp., 14-5-12, \$940,000 SMITH, Richard P. et al, Mortgage 1, Rock View Estates, Lot 12, \$252,000

NEAD, Scott et al, Quicken Loans, Beurmann Sub, Lot 6, \$207,570

BEZEMEK, Karen D. et al, First United Credit Union, Gaines Twp., 7-5-11, \$247,500 KIRKWOOD, Joseph H. et al, Ark-La-Tex Financial Services, Waterford Woods No. 3, Lot 55, \$398,763

GINGRICH, Michelle Lynn et al, Broker Solutions, Bristol Ridge, Lot 27, \$279,739 KRZEMINSKI, Mary Z. et al, Huntington National Bank, Fletcher Farms No. 1, Lot

33, \$375,000 JONES, Elmira et al, Carrington Mortgage Services, Johnson Estates No. 7, Lot 165, \$311,557

PENNINGS, Brett J. et al, Grand River Bank,

Condo-Fairmount Square Condominiums, \$252,000 CLARK, James III et al, Huntington National Bank, Hall's Add, Lot 9, \$204,000

SILVIA, Timothy et al, Huntington National Bank, Condo-Snow Ridge Estates,

\$240,000 DAVIS, Arthur H. et al, First United Credit Union, Cannon Twp., 29-8-10, \$720,000 RYDBECK, John et al, Union Horne Mortgage

Corp., Ada Twp., 26-7-10, \$273,200 KLAASEN, Clark et al, Independent Bank, Adacroft Commons No. 6, Lot 163, \$202,400

KOLLER, Jordan et al, Old National Bank, Cascade Woods No. 4, Lot 78, \$204,000 REDSTONE HOMES LLC, United Bank of Michigan, Condo-Vistas at Rivertown Park, \$213,227

STURTZ TRUST, Keybank, Railside West No. 3, Lot 116, \$488,500 LONG, Thomas et al, Chemical Bank, Railside

West No. 5, Lot 180, \$480,000 WOLTERSTORFF, Jessica et al, Primelending, Bishop Add, Lot 16, \$206,500

VENEKLASE, Bradley S. et al, Fifth Third Bank, Beckwith Hills, Lot 13, \$244,400

STATE TAX LIENS

MPH AUTO INC., \$30,259.96 TIJU ENTERPRISES LLC, \$5,616.98 EQUIKMENT LLC, \$14,043.75

18-02439 - SPICER, Robert J., 2182 Palm Dale SW, Wyoming, Greg J. Ekdahl (Ch. 13) 18-02440 - BRACY, Dorthia L., 2724 Union SE, David C. Andersen (Ch. 13)

18-02441 – SAMMUT, Bradley R. et al, 2209 Madison SE, Travis T. Russell (Ch. 13) 18-02443 - GORDON, Andrew J. & Kathryn L., 2187 Buttrick SE, Ada, Jeremy Shephard

18-02444 - RIDGELL, Dominic C. Jr., 3210 Emery, Lowell, Jacob T. Tighe (Ch. 7)

18-02445 - MCCUNE, James E. & Amy H., 1057 Hollywood NE, Ryan F. Beach (Ch. 13) 18-02457 - BUCKLEY, Curtis T., 2153 Wealthy SE, Michael P. Hanrahan (Ch. 13) 18-02461 – COLLINS, Mariah E., 2115 43rd SE,

Jacob T. Tighe (Ch. 7) 18-02471 - MULLEN, Erin E., 647 Saint Clair NW, David C. Andersen (Ch. 7)

18-02490 - RICHARD, Edward S., 1006 Union SE, James A, Siver (Ch. 7)

18-02499 - STAMP, Jason A., 2025 Wyndham Hill NE, Robert F. Wardrop II (Ch. 7)

PUBLIC RECORD AVAILABLE ONLINE: For the full version of this week's Public Record, visit the Grand Rapids Business Journal's website at grbj.com.

Grand Valley Metro Council to identify funding needs

44 CONTINUED FROM PAGE 3

420 in 2016 to 490 in 2018.

The GVMC transportation department surveyed 2,350 miles of road network in the Kent and eastern Ottawa boundary utilizing the Pavement Surface Evaluation and Rating (PASER) system. Of those miles, 1,657 were on the federal aid network and 693 were on the local network for

GVMC members.

Faber said TIP eligible projects are usually funded with 70 percent federal dollars and 30 percent by the local municipality. although the maximum a project can be federally funded is 80 per-

A given project's PASER rating will determine whether it is eligible for the TIP, as well as what type of funding it may receive. The

PASER rating scale is as follows:
•PASER 1-3: Eligible for recon-

struction funding •PASER 4: Eligible for structural

overlay funding •PASER 5-6: Eligible for sealcoat/

thin overlay funding
• PASER 7: Eligible for crack seal-

ing funding •PASER 8-10: Not eligible for federal funds

TIP eligible projects also will

be determined based on three performance measures - safety, condition and congestion.

In addition to the two meetings scheduled, the GVMC will give other opportunities for the public to participate in TIP development over the next several months, including submitting comments about proposed projects or transportation priorities at gvmc.org/

WMSBF facilitates river for all discussion

44 CONTINUED FROM PAGE 11

As with all Sierra Nevada partners on the project, Resilience IPA will be on tap in both Founders' Grand Rapids and Detroit tap-

rooms mid-December. Other West Michigan brewers that have signed on to brew and sell Resilience IPA include the Mitten Brewing Company and City Built Brewing Company in Grand Rapids, Bell's Brewing Company in Kalamazoo and Virtue Cider in Fennville.

lege's name change to Calvin University: July 10, 2019. The timing coincides with the

birthday of the college's namesake, Reformer John Calvin The class of 2019 will be the 99th and final class to graduate from Calvin College, which awarded its first four-year degrees

1876. The class of 2020 will be the first to graduate from Calvin Uni-The college board of trustees approved the name change in May as part of its Vision 2030 master

in 1921, though it was founded in

core, Calvin plans to pursue this vision: "to become a university with a Christian liberal arts approach to learning; to become a trusted partner for learning throughout life and in service; and to promote a Reformed Christian faith that is global, diverse, generous, committed, hospitable and inspiring."

Craig Lubben, chair of the board of trustees, said he believes the name change will better enable the college to carry out its

"As we look to the future of Calvin, we are confident that this n Heights, Lot 141, \$464,000
D, Mick A. et al, VanDyk Mortgage
Algoma Twp., 33-9-11, \$289,987

Commencement exercise
Preserving residential unname change will help audiences
both familiar with and new to Cal-


vin to better understand its direction and progress."

Michael Le Roy, Calvin's president, said the goal is to reach more populations of students and create more programs.

"Becoming a university challenges us to think in new ways about our role as educators in a changing world," he said.

As Calvin transitions to a university, Le Roy said the school will remain committed to its mission, liberal arts approach to learning and student-centered focus, which he views as hallmarks of a Calvin education.





Home » GVMC To Identify Funding Needs

Banking & Finance, Government, and Travel & Tourism

GVMC to identify funding needs

Number of road miles in Kent, Ottawa rated 'good' has declined from 481 in 2016 to 297 in 2018.

November 30, 2018 | By Ehren Wynder | 0 Comments

(As seen on WZZM 13 TV) The Grand \alley Metro Council has begun the planning process for the fiscal year 2020-23 Transportation Improvement Program.

The TIP identifies transportation projects within Kent and eastern Ottawa counties proposed by local jurisdictions, transit agencies, and state and federal transportation officials. Federal law requires the TIP to be updated every three years.

The Transportation Programming Study Group, a subcommittee of GVMC's Technical Committee, will have two public meetings at 9 a.m. Dec. 3 and Dec. 5 at GVMC's office, 678 Front Ave. NW, Suite 200, Grand Rapids, to select eligible projects for the TIP. The meetings also will have opportunities for public comment:

Over 1,700 road projects in Kent and eastern Ottawa counties will be considered for TIP eligibility.

The initial planning process for the FY2020-23 TIP comes at a critical time for the state of local roads. Andrea Faber, transportation planner for GVMC, said the pavement condition of roads in the GVMC's jurisdiction has gradually been declining over the past three years.

"It's a lack of funding, and it illustrates the need to develop asset management plans with the hope of improving the condition of our network into the future," she said.

According to data from GVMC's transportation department, the number of road miles rated good and fair in Kent and eastern Ottawa counties has declined from 481 good in 2016 to 297 in 2018. The number of road miles rated fair has gone up slightly, 489 in 2016 to 490 in 2018.

In addition, the number of road miles rated poor has risen, from 420 in 2016 to 490 in 2018.

The GVMC transportation department surveyed 2,350 miles of road network in the Kent and eastern Ottawa boundary utilizing the Pavement Surface Evaluation and Rating (PASER) system. Of those miles, 1,657 were on the federal aid network and 693 were on the local network for GVMC members.

Faber said TIP eligible projects are usually funded with 70 percent federal dollars and 30 percent by the local municipality, although the maximum a project can be federally funded is 80 percent.

A given project's PASER rating will determine whether it is eligible for the TIP, as well as what type of funding it may receive. The PASER rating scale is as follows:

- · PASER 1-3: Eligible for reconstruction funding
- PASER 4: Eligible for structural overlay funding
- · PASER 5-6: Eligible for sealcoat/thin overlay funding
- PASER 7: Eligible for crack sealing funding
- PASER 8-10: Not eligible for federal funds

TIP eligible projects also will be determined based on three performance measures — safety, condition and congestion.

In addition to the two meetings scheduled, the GVMC will give other opportunities for the public to participate in TIP development over the next several months, including submitting comments about proposed projects or transportation priorities at gymc.org/tip.





Approved September 26, 2019

TRENDING COMMENTS

- 1. Hospital implementing 're-organization' plan
- 2. Ford airport CEO steps down
- 3. Network provider building data center
- 4 Cities snuff out future marijuana facilities
- 5. DHE puts its mark on GR
- Coffee chain opens location in suburban gas station
- 7. Amway cutting positions

A DELTA DENTAL

We do dental Better

GVMC to discuss Nov. 6 ballot

Great Lakes Commission seeks

software to identify invasive-

Cascade apartment complex

using DNA to identify dog feces

RELATED ARTICLES

proposals

species sellers

- Food chain serves up quick-built eateries
- Construction association presenting Economic Forecast
- 10. Cookie business offers recipe for success











Trends for you . Change

Urban Meyer

Buckeyes coach Urban Meyer will retire after the Rose Bowl

#NationalCookieDay

The Rapid is Tweeting about this

#mileg

1,479 Tweets

#TuesdayThoughts

91K Tweets

#LameDuck

WOOD TV8 is Tweeting about this

Anthony Mantha

#NHLSeattle

Seattle is getting an NHL team

Capitol

88.7K Tweets

Ryan Day

37.3K Tweets

Tariff Man

President Trump dubs himself a 'Tariff Man'

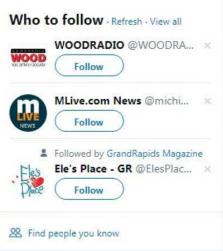




.@GVMC to identify funding needs: Number of road miles in Kent, Ottawa rated

'good' has declined from 481 in 2016 to 297 in 2018, bit.ly/2KMDSGf





© 2018 Twitter About Help Center Terms Privacy policy Cookies Ads info Brand Blog Status Apps Jobs Advertise Marketing Businesses Developers













Grand Valley Metropolitan Council

Transportation Division
FY2020-2023 Transportation Improvement Program Public Meeting
Monday, March 25
Rapid Central Station, 250 Grandville Ave SW, Grand Rapids, Michigan 49503
Sign-In Sheet

				JOIN OUR MAILING LIST?
NAME	ADDRESS	PHONE	EMAIL	Yes No
MIKE JENDRASIAN JAU HUISKEN				
JAU HUISKEN Thoresh Kacrok James Kacrok				
Kenn Witselink				
DANIEL WAUGH				
BenHüsmen				
LIZSCHelling				
Arslan Zecic				
Arslan Zeck Dwightend Joan Jacob Sen Kirst Concaux				
				Y I
Tim Phillips				
				Page 116 of 249

				JOIN OUR MAILING LIST?
NAME	ADDRESS	PHONE	EMAIL	Yes No
Roger Swift				
Lin Morgan				
Roger See of The Dark Horgan George Yang				
Andrea Faber				
Relphmetalf				
Dennis Ken7				
MILLIAN				
	3.30-3310-44			
			-	



Project: Giddings AVE (Franklin north to Wealthy	"Marine of the Contract of the
Comments:	
Giddings street took a beating this winter	
making places along the street dangeriusly	1
trecheous. Pot holes, large pieces on	
concrete in Road. Hus making it difficult	
to manuver 15 Ite a 1-way	

La Kyu First Name	Last Name	
-		
more and a second	you like to be added to our mailing list? Yes No	

GVMC

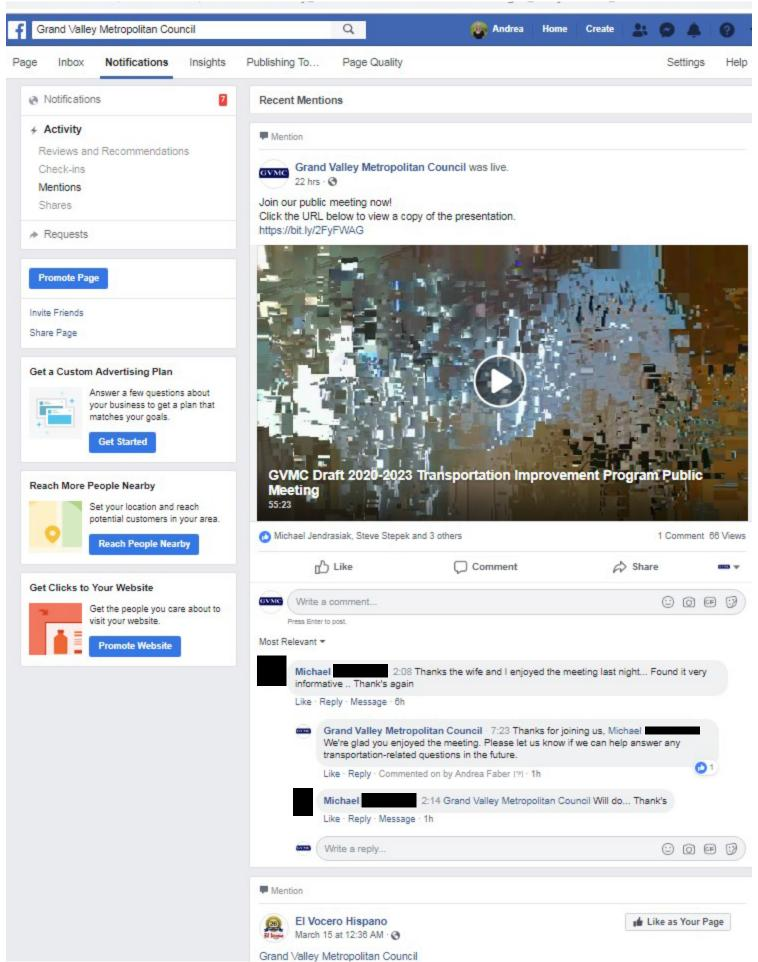
Project: Cyclothy Gust a suggested name Comments: When I went to Visit Chicago There was bicycles everywhere, I think if we could have that very to we could in crease accessisting to call Community members.

To /	
Yernamla	NUñot
First Name	Last Name
Æ E	
1. Would you like to be	added to our mailing list?
TR Yes	
□ No	



Project:	Davi	18 2	NW					
Commer	nts: Thu	λ '		Pul.	14	9.1 (\	·
		Area		filled	with	Puth	oles. It	13 M
Fren	Maf	is Arou	nd A	- Chur	ch (5)	HOMB		ch) as
WELL	as a	Casiro	aun	Hu	Strick	. There	ij G	factory
(Amer	16hh Si	altro's)1	OM DANG	Which	Symi	indivi	dual n	MY MECO
fo 101		. ,	WER.	Mich	v 10	cation		Arounes
Ma	13 084	Broad	May	Apporton	ents D	N HILL	ear In	
EMBN		itcy. Thi	street	Should	be	Tixed of	- LAN-	Whn
		in W-	DAVIS			est is	Tax p	nneg
Shou			NJ IJ			Mill		MAGING
Planir			r the			σ		
		2	<u> </u>					

HU First N	X Vame	Foldy Last Name	
Ä			
,		be added to our mailing list?	







	Project: TIF 2010 Alget St. Cotney Eastern & Masson
	Comments: (hat is being Jone, Utilities, sense, water, do Pavement, Conting, side walks, Time frame
3	Bike lone? Not ofan Money could be better spent in the basice I wifeld like to Sed the field work if on the
3	only grow through the Cines to be custons and compainment Center Couldn't Million in Arber Could Contract that
	word your part de feet or So?
	First Name Last Name Last Name
	1. Would you like to be added to our mailing list?
	Yes

Grand Valley Metro Council 678 Front Ave N.W. Suite 200 Grand Rapids, MI 49504 Phone: 776-3876 Fax: 774-9292

□ No

fort card

2. How did you hear about today's public meeting?



Project: Transportation Improvement Program (TIP)	
Comments: What affect will this have for me with my address being 350 Seywon Ave SB. Widing road from lape Jare they going to reduce the speed from Snawood to Grand Re Also All the truckers and J-Brakes All hours of day. Pull off when Hurning, right on entleside of the road.	1 V
TWYESA First Name RACZOK Last Name 1. Would you like to be added to our mailing list? Yes No	

2. How did you hear about today's public meeting?



Project:	Alger Heights - possible beke paths
Commer	
	Joan Jacobsen
Ī	First Name Last Name
	sman
	1. Would you like to be added to our mailing list? 以 Yes 口 No
	2. How did you hear about today's public meeting? My husband - AlkDelule AlkDelule AlkDelule
İ	



Project:
68TH ST. BETWEEN PLASTER CREEK + HANNAH LAKE
Comments:
15 THIS GOING TO BE 2LANGS OR /LAKE BACK
DIRECTION WITH ACENTER THRAI LANGS OF LANGE BACK PREFERED. WORRIED ABOUT LOSING LAND AND EFFECT
PREEFFORD, WORRED ABOUT LOSUIC LOND AND EFFECT
ON PROPERTY: TAXEN.
ON VENTIANTA TANOS
- 10 - mi 1 6000- 110
FEEL PREE TO CONTACT 48,

MIKE	JONDRASIAK	
First Name	Last Name HUBKEN	
1	u like to be added to our mailing list?	
2. How did yo	u hear about today's public meeting?) エル 刊ළ MAII	

MGYMIC PY2020-2023 TIPA MAN — MAN TO Approved September 26, 2019 -AKAR SKERT · concerned about utilities want to see endence for the bite laure a wount to know the cost of the rake lane speakaly & could be used by pet helps owners the cuttor to decode about the pre lare · Culting mentine todas the power lines Yamin Steapense Yearsider Shortes elwerry feld

e Seguin project in lavell Lywhen will they be releasing more details 4 public meeting at lovell tup?

Public Participation Summary Report

Public Outreach Strategy and Tools Used

Per GVMC's Public Participation Plan (PPP), we reached out to the public at three different milestone points during the development of the TIP, which included:

- 1. The kickoff to the TIP's development
- 2. Draft project lists, environmental justice, and air quality results completed and available for public comment
- 3. Adoption of draft document

(1) <u>Kickoff to TIP Development</u>

We notified the public that GVMC would begin developing the FY2020-2023 TIP in December 2018 in the following ways:

- Posting a notice on gymc.org under "Latest Developments" and on the TIP page on November 21, 2018
- Posting on GVMC's Twitter and Facebook page, which the Rapid and Linc Up also shared with their audiences
- Sending an email through MailChimp to 1,736 people on GVMC's Interested Citizen/Agency list on Monday, November 26
- Sending a press release to the local media on Monday, November 26

The ads notified the public that the TIP development process would begin with two Transportation Programming Study Group (TPSG) meetings scheduled for Monday, December 3 and Wednesday, December 5. The purpose of these meetings was to select projects for the FY2020-2023 TIP. Notices and agendas for all Transportation Programming Study Group meetings were also posted on GVMC's website in a timely manner.

(2) <u>Draft project lists, environmental justice, and air quality results completed and available for public comment</u> Once this milestone was reached, GVMC Staff notified the public that the draft fiscal year FY2020-2023 TIP project lists were available for public comment and invited the public to join GVMC staff to discuss the TIP development process, project lists, the environmental justice analysis, and results of the air quality analysis at a public meeting on Monday, March 25th at 5:30 pm at Rapid Central Station. The meeting was also livestreamed for the convenience of those unable to attend in person.

We notified the public of the meeting and the comment period in the following ways:

- Posting a notice on the Latest Developments and TIP pages on gymc.org on March 7
- Posting notices on GVMC's Twitter and Facebook pages on March 11
- Sharing our Facebook posts with the Rapid and Linc Up to share with their audiences
- Sending an email to 2,158 individuals on the Interested Citizen/Agency List on March 11
- Sending a press release to GVMC's media contacts on March 11
- Placing ads in two local papers on Friday, March 15, 2019: <u>El Vocero</u> and <u>The Grand Rapids Times</u>
- Distributing flyers advertising the public comment period and the public meeting to all libraries and jurisdictions within the MPO area

We ensured that the draft project lists were accessible to the public by placing them on gymc.org along with an interactive map. We asked the public to provide comments on the document by Wednesday, April 17, 2019. Thirteen members of the public and several staff members from GVMC and MDOT attended the March 25th public meeting, where staff made a brief presentation of the draft TIP list of projects and deficient road segments, explained the corresponding maps and the TIP development process, went over the Environmental Justice and air quality analyses, and answered any questions that were brought up. Three individuals livestreamed the meeting.

Prior to this meeting, staff conducted an Environmental Justice (EJ) analysis, and as a result, sent 12,863 direct mail informational postcards to residents on March 11, which informed them that their home or business may be impacted by a transportation improvement project scheduled to take place in their area between 2020 and 2023. The postcard also included an invitation to the March 25th public meeting and notified the public that the comment period would conclude on April 17, 2019.

(3) Adoption of Draft Document

Once the draft TIP document was complete, GVMC staff brought it to the Technical and Policy Committees and GVMC board for approval. Public comment opportunities were available at all three committee meetings. The public was notified that the TIP was being approved by an announcement on the Latest Developments and TIP pages on gvmc.org and by announcements on GVMC's Twitter and Facebook pages, which were also shared with the Rapid and Linc Up. All notices were posted on April 24th.

No members of the public attended the Tech or Policy Committee or the GVMC Board meetings.

Comments and Responses

Throughout the course of the development of the TIP, staff received 16 phone calls, 20 emails, and 13 consultation responses. Comments were responded to in the manner in which they were received. For instance, emailed comments received emailed replies, while comments that the public phoned in were recorded by hand and responded to verbally. Many of the comments were directed to the responsible jurisdiction as well.

Public Participation Tools Used

GVMC staff utilized the following public participation tools to reach the public:

- (1) GVMC's website: www.gvmc.org
- (2) Newspaper ads in <u>The Grand Rapids Times</u> and <u>El Vocero</u>
- (3) Informational emails sent to our Interested Citizen/Agency List
- (4) Direct mail postcards to citizens whose addresses were flagged during our EJ analysis
- (5) Flyers sent to local jurisdictions and libraries for posting
- (6) GVMC's social media pages (Facebook and Twitter), as well as The Rapid and Linc Up's Facebook page
- (7) Press releases to the local media

Members of the Public Reached

<u>El Vocero</u> circulation: print—5,000-8,000; web—between 1,500 – 3,000 reached daily; and Facebook—over 11,000 local followers. All ads are included in social media posts.

The Grand Rapids Times circulation: 6,000

Current Members of the Interested Citizen/Agency List: 2,221

Number of libraries within the MPO area that received flyers for posting: 32

Number of jurisdictions (cities, agencies, townships, etc.) within the MPO area that posted flyers: 47

Web impressions: 9,857 unique visits between November 21, 2018 (the date our first web ad was posted) and May 15, 2019 (the date the draft TIP was approved at the Policy Committee). Of these, 5,856 visits were to our Home page (where "latest developments" are posted, and 2,370 were to our TIP page).

GVMC Facebook "likes": 484 likes and 513 follows

Twitter Followers: 17

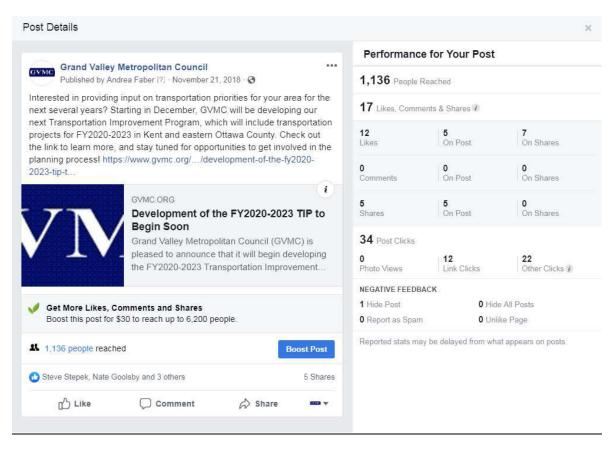
The table below shows the estimated number of people reached through our social media, email and web campaigns

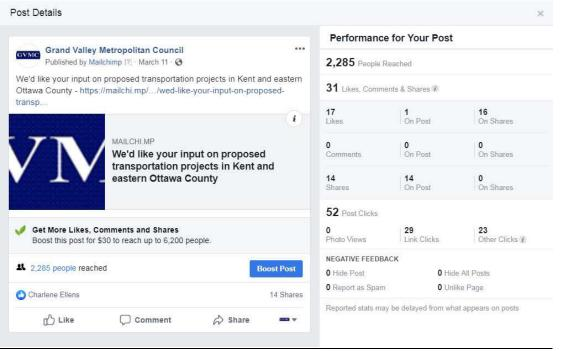
	Page Views	Facebook	Twitter	Emails	Total
		Reach	Impressions	Opened	
Milestone 1 Ads	76	1,136	113	461 (27.6%)	1,325
Milestone 2 Ads	48	2,285	61	469 (22.7%)	2,394
Milestone 3 Ads	12	1,770	39	NA	1,821

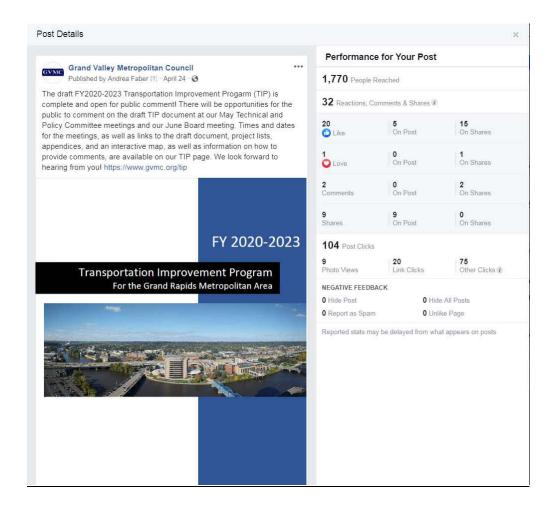
The table below shows the engagement rates of our email and social media campaigns.

	Facebook Likes, Comments and Shares	Facebook Post Clicks	Twitter Engagements	Emails Clicked
Milestone 1 Ads	17	34	1	29
Milestone 2 Ads	31	52	1	70
Milestone 3 Ads	32	104	2	NA

(see below for additional information)







Tweet Activity



Tweet Activity

GVMC @GVMC	Impressions	61
We'd like your input on proposed transportation projects in Kent and eastern Ottawa County -	Total engagements	1
https://mailchi.mp/3bc74de05621/wed-like-your-input- on-proposed-transportation-projects-in-kent-and- eastern-ottawa-county	Link clicks	1

Tweet Activity

GVMC @CVMC	Impressions	39
GVMC's Draft FY2020-2023 Transportation Improvement Program (TIP), which contains	Total engagements	2
transportation projects for the Grand Rapids area for those four years, is complete and open for public comment! To view the document and provide comment, please visit: https://www.gvmc.org/tip	Link clicks	2

GVMC FY2020-2023 TIP

Transportation Improvement Program

Approved September 26, 2019

SUBMIT A COMMENT

The Transportation Improvement Program (TIP) identifies proposed projects developed by local agencies in accordance with the joint regulations of the Federal Highway Administration (FTA). These regulations establish the TIP as the programming phase of the overall continuing, comprehensive, and cooperative (3C) planning process. This planning process includes local jurisdictions, transit agencies, and state and federal transportation officials. All federal monies returned to the Grand Rapids metro area from the federal fuel tax are distributed through this process.

Public notice of public participation activities and time established for public review of and comments on the TIP will satisfy the Program of Projects (POP) requirements for Section 5307 public involvement.

FY2020-2023 TIP Development Updates

DRAFT FY2020-2023 TIP UPDATE: THE DRAFT FY2020-2023 TIP IS COMPLETE AND OPEN FOR PUBLIC COMMENT.

There will be opportunities for the public to comment on the TIP at the following meetings

Technical Committee Meeting

Wednesday, May 1 9:30 am Kent County Road Commission 1500 Scribner Ave. NW Grand Rapids, Michigan

Policy Committee Meeting Wednesday, May 15 9:30 am Kent County Road Commission 1500 Scribner Ave. NW Grand Rapids, Michigan

GVMC Board Meeting Thursday, June 6 8:30 am Kent County Commission Chambers 300 Monroe Ave NW, Room 310 Grand Rapids, Michigan

Individuals with disabilities requiring auxiliary aids or services and those requiring interpreter or translation assistance should contact GVMC at least four working days before the scheduled meetings.

The draft TIP document describes transportation priorities for the next four years and includes feedback received from the consultation and public involvement processes and information regarding the Environmental Justice (EJ) analysis.

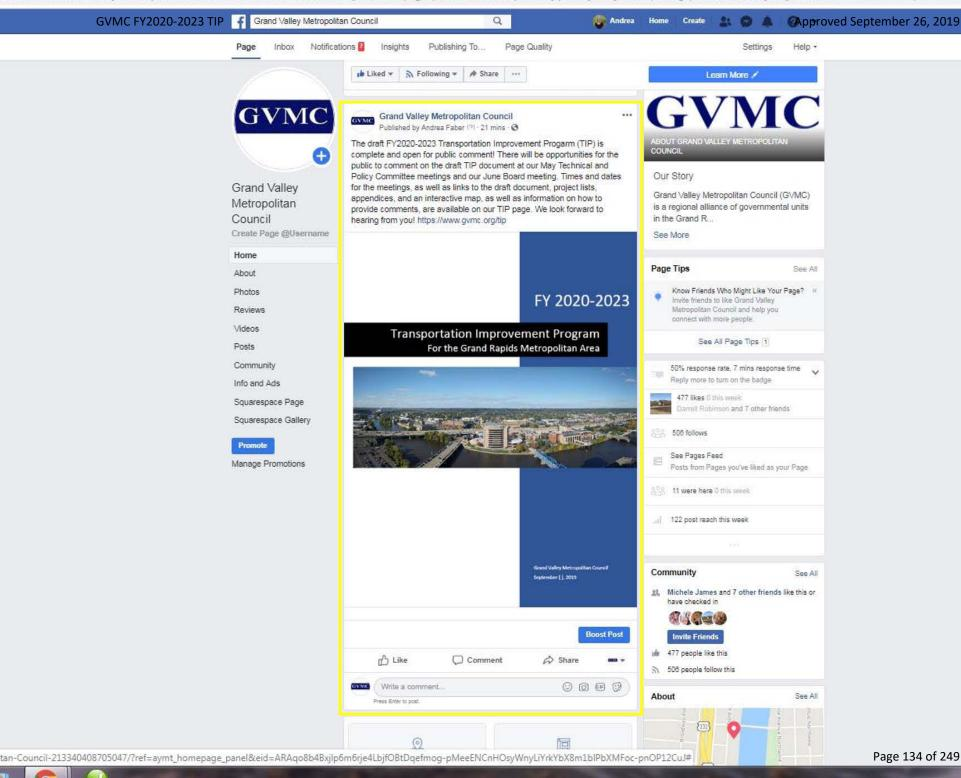
If you wish to comment on the draft document but are unable to attend one of these meetings, comments will be accepted up until GVMC's Board meeting on Thursday, June 6. Links to the draft document, appendices, project lists, and an interactive map are available below. Hard copies of the document are available upon request at GVMC's offices, located at 678 Front Avenue NW. Suite 200, Grand Rapids, MI, 49504. If you would like more information about the TIP document, or to submit comments about it, please contact Laurel Joseph by phone at (616) 776-7610, e-mail <u>laurel.joseph@gvmc.org</u>, or mail your correspondence to GVMC's office (see address above). Comments can also be submitted by using the "Submit a Comment" button above.

Draft FY2020-2023 TIP Document (without appendices)
Draft FY2020-2023 TIP Project List
Draft FY2020-2023 TIP Illustrative List of Projects (currently unfunded)
Draft FY2020-2023 TIP Appendix A
Draft FY2020-2023 TIP Appendix B
Draft FY2020-2023 TIP Appendix C-I

Public Involvement, Consultation, and Environmental Justice (EJ) Schedule for the FY2020-2023 TIP











Trends for you Change

#GeminiMan

Who'll save you from yourself
Promoted by Gemini Man

De Gea

49.7K Tweets

Arsenal

180K Tweets

#AdminProfessionalsDay

Celebrating people in support roles on Admin Professionals Day

#SheThePeople2020

16.8K Tweets

#WednesdayWisdom

104K Tweets

Justin DeRosier

#DenimDay

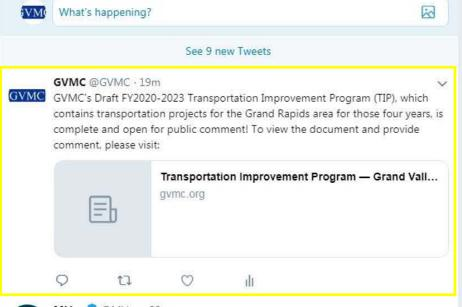
7,255 Tweets

5 Jobs

What are five of the jobs you've had throughout your career?

Johnson County

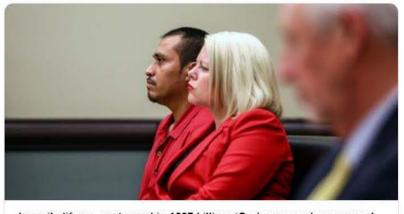
1,212 Tweets





MLive @ @MLive · 20m

Juvenile lifer re-sentenced in 1997 killing: 'God answered my prayers,' victim's mother says



Juvenile lifer re-sentenced in 1997 killing: 'God answered my prayer,'...

Juan Nunez, who was 16 when he killed James "Scott" Anderson in a 1997 holdup at Pereddies in Holland, was resentenced Wednesday, April 24, to mlive.com

M



The Rapid liked





© 2019 Twitter About Help Center Terms Privacy policy Cookies Ads info Brand Blog Status Apps Jobs Marketing Businesses Developers



